

# Parcel Map Review Committee Staff Report

Meeting Date: January 14, 2021 Agenda Item: 7B

TENTATIVE PARCEL MAP CASE NUMBER: WTPM20-0014 Pleasant Valley Ranch 1

BRIEF SUMMARY OF REQUEST: Request to divide 20 acres into four lots of five

acres.

STAFF PLANNER: Planner's Name: Dan Cahalane

Phone Number: 775.328.3628

E-mail: <u>dcahalane@washoecounty.us</u>

### **CASE DESCRIPTION**

For possible action, hearing, and discussion to approve a tentative parcel map dividing a 20-acre parcel into four parcels of five (5) acres each. This is a second or subsequent parcel map.

Applicant: Harry C Fry

Property Owner: Pleasant Valley Ranch

**Estates LLC** 

Location: 16100 Rocky Vista Rd

 APN:
 017-410-38

 Parcel Size:
 20 acres

Master Plan: Rural Residential,

Suburban Residential

Regulatory Zone: Medium Density Rural

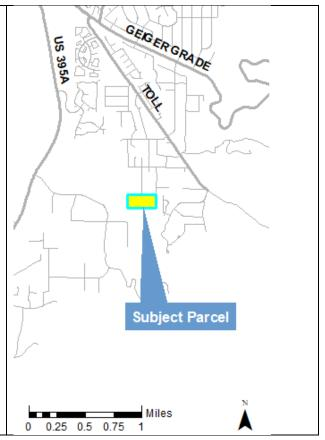
(±11%), Low Density Suburban (±52%) Medium

Density Suburban (±37%)

Area Plan: South Valleys
Citizen Advisory Board: South Truckee

Meadows/Washoe Valley

Development Code: Authorized in Article 606
Commission District: 2 – Commissioner Lucey



### STAFF RECOMMENDATION

APPROVE WITH CONDITIONS

### **POSSIBLE MOTION**

I move that, after giving reasoned consideration to the information contained within the staff report and the information received during the public meeting, that the Washoe County Parcel Map Review Committee approve Parcel Map Case Number WTPM20-0014 for Pleasant Valley Ranch Estates LLC , subject to the conditions of approval included as Exhibit A with the staff report, and make the determination that the following criteria is or will be adequately provided for pursuant to Washoe County Code, Section 110.606.30

(Motion with Findings on Page 9)

**DENY** 

# **Staff Report Contents**

Parcel Map	3
WBLA20-0014	5
Tentative Parcel Map Evaluation	6
South Valleys Area Plan	6
South Valleys Area Plan Modifiers	7
Development Information	7
Reviewing Agencies	7
Recommendation	9
Review Criteria	9
Appeal Process	10
Exhibits Contents	
Conditions of Approval	Exhibit A
Engineering Memo	Exhibit B
Washoe County Health District Memo	Exhibit C
Washoe County Water Rights Memo	Exhibit D
Washoe County Parks Program Memo	Exhibit E
Project Application	Exhibit E

### **Parcel Map**

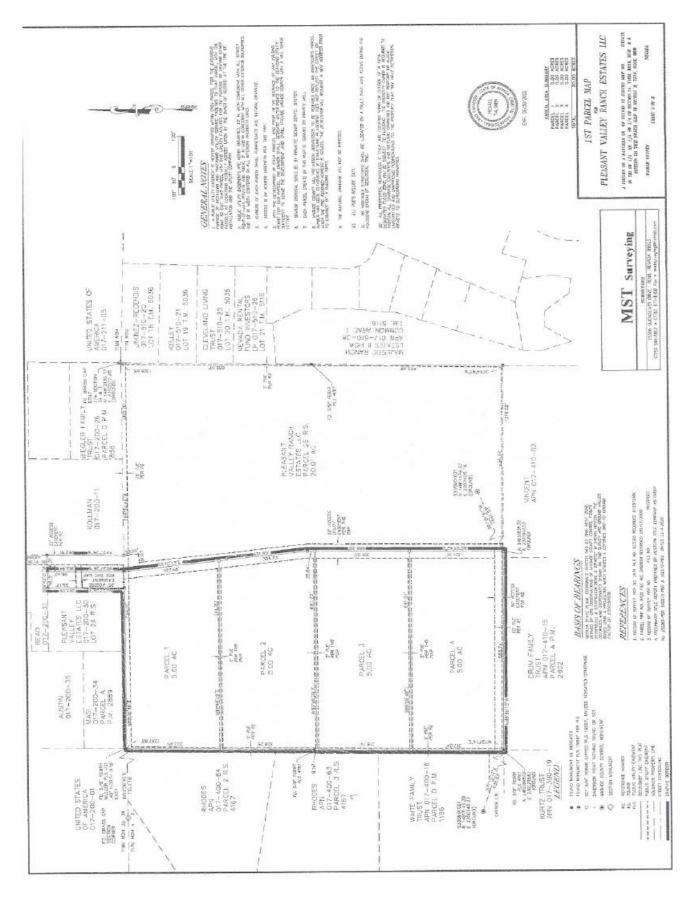
The purpose of a parcel map is to allow for the creation of subdivisions, merger and re-subdivision of existing lots, and common-interest communities consisting of four or fewer parcels pursuant to Washoe County Code Chapter 110, Article 606, *Parcel Maps*. A tentative parcel map must be submitted to the Planning and Building Division for the purpose of review prior to or concurrent with the final parcel map. Every tentative parcel map must be prepared by a professional land surveyor. The parcel map process exists to establish reasonable standards of design and procedures for subdividing in order to further the orderly layout and use of land and insure proper legal descriptions and monumenting of subdivided land. Additionally, the process helps to safeguard the public health, safety and general welfare by establishing minimum standards of design and development for any land division platted in the unincorporated area of Washoe County. If the Washoe County Parcel Map Review Committee grants an approval of the tentative parcel map, that approval is subject to conditions of approval. Conditions of approval are requirements that may need to be completed during different stages of the proposed project. Those stages are typically:

Staff Report Date: December 30.2020

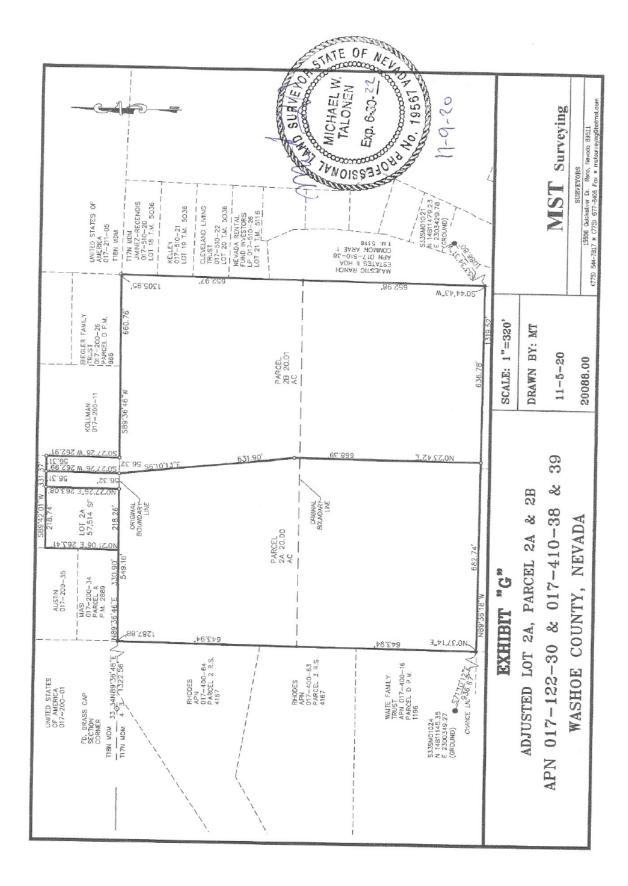
- Prior to recordation of a final map.
- Prior to obtaining a final inspection and/or a certificate of occupancy on a structure.
- Prior to the issuance of a business license or other permits/licenses.
- Some conditions of approval are referred to as "operational conditions." These conditions must be continually complied with for the life of the project.

Within 22 months from the date of approval of the tentative parcel map, the applicant must file a final parcel map along with any required supporting materials with the Planning and Building Division and the County Engineer showing that all conditions imposed by the Washoe County Parcel Map Review Committee have been met. Approval or conditional approval of a tentative parcel map imposes no obligation on the part of the Director of the Planning and Building Division or the Washoe County Board of County Commissioners to approve the final parcel map or to accept any public dedication shown on the tentative or final parcel map. Failure to submit a complete final parcel map and pay the required fees within the two-year time period shall cease any further action on the map and shall render the tentative parcel map as expired.

The conditions of approval for Tentative Parcel Map Case Number WTPM20-0014 is attached to this staff report and will be included with the action order if approved by the Parcel Map Review Committee.



Site Plan



WBLA20-0014 (Pending)

### **Tentative Parcel Map Evaluation**

Regulatory Zone: Medium Density Rural (±11%), Low Density Suburban (±52%)

Medium Density Suburban (±37%)

Maximum Lot Potential: 31 dwelling units (1 MDR, 8 LDS, 22 MDS)

Number of Lots on Parcel Map: 4

Minimum Lot Size Required: 4 acres (Medium Density Rural)

Minimum Lot Size on Parcel Map: 5 acres
Minimum Lot Width Required: 200ft
Minimum Lot Width on Parcel Map: 317ft

The tentative parcel map meets all minimum requirements for the *Medium Density Rural* regulatory zone.

Development Suitability Constraints: The South Valleys Development Suitability Map, a part of the

South Valleys Area Plan, identifies the subject parcel as most

Staff Report Date: December 30.2020

suitable for development and slopes greater than 15%.

Hydrographic Basin: The subject parcel is within the Pleasant Valley Hydrographic

Basin.

The subject parcel is *inside* the Truckee Meadows Service Area (TMSA).

The requested parcel map is not proposed to be a second or subsequent division of a parcel map approved within the last five years. However, the property is contiguous to another parcel under the same ownership in which a separate parcel map application has been submitted and is under review by Washoe County. Therefore, this is considered a second or subsequent parcel map in accordance with NRS 278.462(3)(b), and Washoe County may require any reasonable improvement, but not more than would be required if the parcel were a subdivision.

Currently, APN 017-410-38 is 19.67-acres in size. The lot lines are in the process of being adjusted within WBLA20-0014, as referenced above, in order to make APN 017-410-38 20-acres in size prior to this application and re-orientate the parcel. Staff has conditioned the approval of this parcel map on the recordation of WBLA20-0014.

### **South Valleys Area Plan**

The subject parcel is located within the South Valleys Area Plan. The following is the pertinent policy from the Area Plan:

### Relevant Area Plan Policies Reviewed

Policy	Brief Policy Description	Complies	Condition of Approval
SV 2.14	Efficient use of infrastructure; conservation of recharge area, habitat & open vistas	Yes	NA
SV 3.6	Emergency/secondary access from Toll Road Area to US 395 via Rhodes Rd is desired	Yes	NA
SV 15.6	Access to existing trails will be protected and improved through dedication whenever possible	Yes	The Washoe County Parks Program provided conditions of approval in Exhibit A.
SV 24.1	Protection and Enhancement of Groundwater Recharge; Water Resources & Land Use; Water Resource Commitments; Groundwater Resource Development & Management of Water Quality	Yes	The Washoe County Water Rights Coordinator provided conditions of approval in Exhibit A.

SV 24.5	New development in Eagle Valley, Pleasant Valley, and Truckee Meadows hydro-basins require certificated or permitted water rights	Yes	The Washoe County Water Rights Coordinator provided conditions of approval in Exhibit A.
SV 24.7	Water rights shall be dedicated to Washoe County	Yes	The Washoe County Water Rights Coordinator provided conditions of approval in Exhibit A.

Staff Report Date: December 30.2020

# **South Valleys Area Plan Modifiers**

110.210.05(b) Pleasant Valley Hydrographic Basin, Eagle Valley Hydrographic Basin, and Truckee Meadows Hydrographic Basin

<u>Staff Comment</u>: The application was forwarded to the Washoe County Water Rights Coordinator, who provided conditions of approval in Exhibit A.

### **Development Information**

The subject parcel is undeveloped as outlined in the reoriented parcels per WBLA20-0014.

# **Reviewing Agencies**

The following agencies received a copy of the project application for review and evaluation:

Agency	Sent to Review	Responded	Provided Conditions	Contact
Nevada Dept of Env Protection	$\boxtimes$			
Nevada Div of Wildlife	$\boxtimes$			
Washoe County Building and Safety	$\boxtimes$			
Washoe County Parks and Open Spaces	×	$\boxtimes$	$\boxtimes$	Sophia Kirschenman – Parks Planner skirschenman@washoecounty.us
Washoe County Water Rights		×	×	Vahid Behmaram – Water Rights Manager vbehmaram@washoecounty.us
Washoe County Engineering	×	$\boxtimes$	$\boxtimes$	Wayne Handrock – County Surveyor whandrock@washoecounty.us
Washoe County Sheriff	$\boxtimes$			
WCHD – Environment Health	$\boxtimes$	$\boxtimes$	$\boxtimes$	David Kelly – EHS Supervisor dakelly@washoecounty.us
WCHD- EMS	$\boxtimes$			
Truckee Meadows Fire Protection District				
RTC Washoe	$\boxtimes$			
Washoe Storey Conservation District	$\boxtimes$			
Nevada Historic Preservation	×			

All conditions required by the contacted agencies can be found in Exhibit A, Conditions of Approval.

### **Staff Comment on Required Findings**

WCC Section 110.606.30 (i) requires that all of the following findings be made to the satisfaction of the Washoe County Parcel Map Review Committee before granting approval of the request. Staff

has completed an analysis of the application and has determined that the proposal is in compliance with the required findings as follows.

- 1) General improvement considerations for all parcel maps including, but not limited to:
  - a) Environmental and health laws and regulations concerning water and air pollution, the disposal of solid waste, facilities to supply water, community or public sewage disposal and, where applicable, individual systems for sewage disposal.
    - <u>Staff Comment</u>: The application was routed to the Washoe County Health District and Washoe County Water Rights Coordinator. Environmental Health provided conditions of approval regarding septic soil standards. The Water Rights coordinator provided conditions regarding domestic wells and relinquishment of water rights.
  - b) The availability of water which meets applicable health standards and is sufficient for the reasonably foreseeable needs of the subdivision.
    - <u>Staff Comment</u>: The application was routed to the Washoe County Health District and Washoe County Water Rights Coordinator. Environmental Health provided conditions of approval regarding septic soil standards. The Water Rights coordinator provided conditions regarding domestic wells and relinquishment of water rights.
  - c) The availability and accessibility of utilities.
    - <u>Staff Comment</u>: The parcel does not have access to municipal water or sewerage. Therefore, the applicant is required to complete a test trench prior to the installation of a septic system and relinquish water rights in accordance with the conditions provided by Environmental Health and the Water Rights Coordinator.
  - d) The availability and accessibility of public services such as schools, police and fire protection, transportation, recreation and parks.
    - <u>Staff Comment</u>. The proposed application will only create 4 parcels. They impact of these 4 parcels are considered minimal and will be addressed at the building permit stage, particularly fire access conditions. The application was forwarded to Washoe County Sheriff, Washoe County Engineering, RTC Washoe, and Washoe County Parks Program. The Washoe County Parks Program provided conditions requiring a 20ft public trail easement and a historic preservation note as outlined in Exhibit A.
  - e) Conformity with the zoning ordinances and master plan.
    - <u>Staff Comment</u>: Staff reviewed the application against the Development Code as outlined in the Tentative Parcel Map evaluation above. Staff also reviewed the application against South Valleys Area plan policies SV 2.14, SV3.2, SV3.6, SV24.1, SV24.2, SV24.5, and SV 24.7 as outlined above.
  - f) General conformity with the governing body's master plan of streets and highways.
    - <u>Staff Comment</u>: The proposed application is in conformity with the master plan's streets and highways. It specifically advances South Valleys Area Plan policy 3.6 by providing a public access easement that connects Toll Road to US 395 via Rocky Vista Rd and Chance Ln.
  - g) The effect of the proposed subdivision on existing public streets and the need for new streets or highways to serve the subdivision.
    - <u>Staff Comment</u>: The proposed application will only create 4 parcels. This is not sufficient to require new streets or highways.
  - h) Physical characteristics of the land such as floodplain, slope and soil.
    - <u>Staff Comment</u>: The north western part of the current parcels have slopes greater than 15%. However, each parcel is more than 5 acres in size, providing ample area to build a single family residence on areas considered more suitable for development.

- i) The recommendations and comments of those entities reviewing the tentative parcel map pursuant to NRS 278.330 and 278.348, inclusive.
  - <u>Staff Comment</u>: These provisions of statue refer to the preparation of tentative maps. All recommend conditions of approval from the reviewing agencies have been included with the staff report.
- j) The availability and accessibility of fire protection including, but not limited to, the availability and accessibility of water and services for the prevention and containment of fires including fires in wild lands.
  - <u>Staff Comment</u>: The application includes public access sufficient for TMFPD to provide fire access. All additional fire access and fire regulation will be addressed at the building permit stage.
- k) Community antenna television (CATV) conduit and pull wire.
  - <u>Staff Comment</u>: There is access to CATV conduit and pull wire.
- I) Recreation and trail easements.
  - <u>Staff Comment</u>: The application was forwarded to Washoe County Parks Program, who provided conditions requiring a 20ft public trail easement connecting two BLM parcels as outlined in Exhibit A in accordance with WCC 110.604.55
- 2) Subdivision improvement considerations for second or subsequent parcel maps pursuant to Section 110.606.30(d) and which are in addition to the criteria listed above.
  - <u>Staff Comment</u>: Staff and reviewing agencies provided conditions for any reasonable improvement up to subdivision requirement in accordance with NRS278.462(3)(b). This application has been noticed in accordance with WCC 110.606.30(d).

### Recommendation

After a thorough analysis and review, Parcel Map Case Number WTPM20-0014 is being recommended for approval with conditions. Staff offers the following motion for the Parcel Map Review Committee's consideration.

### **Review Criteria**

I move that, after giving reasoned consideration to the information contained within the staff report and the information received during the public meeting, that the Washoe County Parcel Map Review Committee approve Parcel Map Case Number WTPM20-0014 for Pleasant Valley Ranch Estates LLC, subject to the conditions of approval included as Exhibit A with the staff report, and make the determination that the following criteria is or will be adequately provided for pursuant to Washoe County Code, Section 110.606.30:

- 1) General improvement considerations for all parcel maps including, but not limited to:
  - a) Environmental and health laws and regulations concerning water and air pollution, the disposal of solid waste, facilities to supply water, community or public sewage disposal and, where applicable, individual systems for sewage disposal;
  - b) The availability of water which meets applicable health standards and is sufficient for the reasonably foreseeable needs of the subdivision;
  - c) The availability and accessibility of utilities;
  - d) The availability and accessibility of public services such as schools, police and fire protection, transportation, recreation and parks;
  - e) Conformity with the zoning ordinances and master plan;
  - f) General conformity with the governing body's master plan of streets and highways;

g) The effect of the proposed subdivision on existing public streets and the need for new streets or highways to serve the subdivision;

Staff Report Date: December 30.2020

- h) Physical characteristics of the land such as floodplain, slope and soil;
- The recommendations and comments of those entities reviewing the tentative parcel map pursuant to NRS 278.330 and 278.348, inclusive;
- j) The availability and accessibility of fire protection including, but not limited to, the availability and accessibility of water and services for the prevention and containment of fires including fires in wild lands;
- k) Community antenna television (CATV) conduit and pull wire; and
- Recreation and trail easements.
- 2) Subdivision improvement considerations for second or subsequent parcel maps pursuant to Washoe County Code, Section 110.606.30(d) and which are in addition to the criteria listed above.

### **Appeal Process**

Parcel Map Review Committee action will be effective 10 calendar days after the written decision is filed with the Secretary to the Parcel Map Review Committee, unless the action is appealed to the Washoe County Board of County Commissioners, in which case the outcome of the appeal shall be determined by the Board of County Commissioners. Any appeal must be filed in writing within 10 calendar days from the date the written decision is filed with and signed by the Secretary of the Parcel Map Review Committee and mailed to the applicant.

Applicant: Harry C Fry

301 Flint St.

Reno, NV 89501

Owner: Pleasant Valley Ranch Estates LLC

301 Flint St.

Reno, NV 89501

Representatives: Michael Talonen

15506 Quicksilver Dr. Reno, NV 89511



# Conditions of Approval

Tentative Parcel Map Case Number WTPM20-0014

The tentative parcel map approved under Parcel Map Case Number WTPM20-0014 shall be carried out in accordance with the conditions of approval granted by the Washoe County Parcel Map Review Committee on January 14, 2021. Conditions of approval are requirements placed on a permit or development by each reviewing agency. These conditions of approval may require submittal of documents, applications, fees, inspections, amendments to plans, and more. These conditions do not relieve the applicant of the obligation to obtain any other approvals and licenses from relevant authorities required under any other act or to abide by all other generally applicable codes, and neither these conditions nor the approval by the County of this project/use override or negate any other applicable restrictions on uses or development on the property.

<u>Unless otherwise specified</u>, all conditions related to the approval of this tentative parcel map shall be met or financial assurance must be provided to satisfy the conditions of approval prior to the recordation of a final parcel map. The agency responsible for determining compliance with a specific condition shall determine whether the condition must be fully completed or whether the applicant shall be offered the option of providing financial assurance. All agreements, easements, or other documentation required by these conditions shall have a copy filed with the County Engineer and the Planning and Building Division.

Compliance with the conditions of approval related to this tentative parcel map is the responsibility of the applicant, his/her successor in interest, and all owners, assignees, and occupants of the property and their successors in interest. Failure to comply with any of the conditions imposed in the approval of the tentative parcel map may result in the institution of revocation procedures.

Washoe County reserves the right to review and revise the conditions of approval related to this tentative parcel map should it be determined that a subsequent license or permit issued by Washoe County violates the intent of this approval.

For the purpose of conditions imposed by Washoe County, "may" is permissive and "shall" or "must" is mandatory.

Conditions of approval are usually complied with at different stages of the proposed project. Those stages are typically:

- Prior to recordation of a final map.
- Prior to obtaining a final inspection and/or a certificate of occupancy.
- Prior to the issuance of a business license or other permits/licenses.
- Some "conditions of approval" are referred to as "operational conditions." These conditions must be continually complied with for the life of the project.

The Washoe County Commission oversees many of the reviewing agencies/departments with the exception of the following agencies.

 The DISTRICT BOARD OF HEALTH, through the Washoe County Health District, has jurisdiction over all public health matters in the Health District. Any conditions set by the Health District must be appealed to the District Board of Health. FOLLOWING ARE CONDITIONS OF APPROVAL REQUIRED BY THE REVIEWING AGENCIES. EACH CONDITION MUST BE MET TO THE SATISFACTION OF THE ISSUING AGENCY.

### Washoe County Planning and Building Division

1. The following conditions are requirements of the Planning and Building Division, which shall be responsible for determining compliance with these conditions.

Contact: Dan Cahalane, Planner, dcahalane@washoecounty.us 775-328-3628

- a. The applicant shall attach a copy of the action order approving this project to all permits and applications (including building permits) applied for as part of this tentative parcel map.
- b. The final map shall be in substantial compliance with all plans and documents submitted as part of this tentative parcel map application, and with any amendments imposed by the Parcel Map Review Committee. All documentation necessary to satisfy the conditions noted below shall accompany the final map when submitted to the County Engineer and the Planning and Building Division.
- c. The applicant shall comply with all the conditions of approval and shall submit a final map for signature by the Director of the Planning and Building Division within 22 months from the date of approval by the Parcel Map Review Committee. Each agency responsible for imposing conditions may determine whether its conditions must be fully completed or whether the applicant shall be offered the option of providing financial assurances as a means of assuring compliance.
- d. The final map shall contain the following jurat:

### DIRECTOR OF PLANNING AND BUILDING CERTIFICATE

THE FINAL PARCEL MAP CASE NO. WTPM20-0014 MEETS ALL APPLICABLE STATUTES, ORDINANCES AND CODE PROVISIONS; IS IN SUBSTANTIAL CONFORMANCE WITH THE TENTATIVE MAP AND ITS CONDITIONS, WHICH ARE INCORPORATED HEREIN BY THIS REFERENCE, AND THOSE CONDITIONS HAVE BEEN SATISFIED FOR RECORDATION OF THIS MAP. THE OFFER(S) OF DEDICATION IS (ARE) REJECTED AT THIS TIME, BUT WILL REMAIN OPEN IN ACCORDANCE WITH NEVADA REVISED STATUTES CHAPTER 278.

THIS FINAL	_ MA	P IS APPE	ROVED AN	D ACCEPT	ED THI	S	DAY	OF
		, 20	, BY T	HE DIREC	TOR O	F PLANN	ING A	۱ND
BUILDINIG	OF	WASHOE	COUNTY,	NEVADA,	IN AC	CORDAN	CE W	/ITH
<b>NEVADA RI</b>	EVISE	ED STATU	ΓES 278.47	1 THROUG	H 278.4	725.		

### MOJRA HAUENSTEIN, DIRECTOR, PLANNING AND BUILDING DIVISION

- e. The applicant shall provide verification to the Planning and Building Division that all conditions from the Truckee Meadows Fire Protection District have been satisfied.
- f. The applicant has indicated that the proposed improvements will not exceed the major grading thresholds that require a special use permit. If the final construction drawings for the map include grading that exceeds the *Major Grading Permit Thresholds* listed in Article 438 Grading Standards, the applicant shall apply for a special use permit for grading; this

- approval may take up to three months to process. In addition, all related standards within the Washoe County Development Code shall be met on the construction drawings.
- g. The approval for this tentative parcel map does not include improvements for driveways to building pads. Grading for access to building pads, if they exceed the criteria stated in the previous condition, shall require a special use permit.
- h. Approval of the application is conditioned upon the recordation of WBLA20-0014. No final map shall be processed without proof of recordation of WBLA20-0014.

### **Washoe County Engineering and Capital Projects**

2. The following conditions are requirements of the Engineering and Capital Projects, which shall be responsible for determining compliance with these conditions.

### Contact: Wayne Handrock, whandrock@washoecounty.us

- a. Comply with the conditions of the Washoe County technical check for this map.
- b. Complete the Surveyor's Certificate.
- c. Add the following note to the final map; "For each parcel created by this final map, access roadway and drainage improvements meeting the requirements of Washoe County Development Code are required with said improvements to be included within an approved residential building permit. Said improvements shall include minimum 20' wide gravel roadway able to support emergency vehicle travel with appurtenant drainage improvements".
- d. All boundary corners must be set.
- e. Place a note on the map stating that the natural drainage will not be impeded.
- f. Add a Security Interest Holder's Certificate to the map if applicable.
- g. Grant 20 foot wide private drainage easement for the existing drainage ditch that crosses through lots 1 through 4.
- h. Grant a 50 foot wide access and public utility easement (for Chance Lane) along the south side of parcel 4.
- i. Grant easements for snow storage and signage.
- j. Prior to final map approval, the following preliminary designs meeting the requirements of Washoe County Development Code Chapter 110 shall be prepared by a licensed engineer and submitted to Washoe County Engineering for review:
- k. Preliminary design of access roadway and drainage improvements to each proposed parcel with associated access/drainage easements shown on the final map. The preliminary design shall include minimum 20' wide gravel roadway able to support emergency vehicle travel with appurtenant drainage improvements. Preliminary design drawings shall include, but not limited to, existing ground contours (2' maximum interval), finished grade contours, extents of cut/fill slopes, roadway profile with grades (14% max), roadway cross section, culvert locations, and drainage improvements to perpetuate existing drainage patterns.
- I. Preliminary lot grading plan for each parcel {OR IDENTIFY SPECIFIC PARCELS} to determine a buildable site is available. Preliminary lot grading plan shall include existing ground contours (2' maximum interval), finished grade contours, extents of cut and fill slopes, and drainage improvements needed to perpetuate existing and proposed drainage.

- m. Add the following note to the final map; "For each parcel created by this final map, access and drainage improvements meeting the requirements of Washoe County Development Code are required with said improvements to be included within an approved residential building permit.
- n. Add the following note to the map; "All properties, regardless if they are located within or outside of a FEMA designated flood zone, may be subject to flooding. The property owner is required to maintain all drainage easements and natural drainages and not perform or allow unpermitted and unapproved modifications to the property that may have detrimental impacts to surrounding properties."

### **Washoe County Health District**

3. The following conditions are requirements of Environment Health Services, which shall be responsible for determining compliance with these conditions.

# Contact: David Kelly, <a href="mailto:dakelly@washoecounty.us">dakelly@washoecounty.us</a>

 Washoe County Health District (WCHD) requires a test trench to be completed on each proposed parcel. Test trench reports must be provided prior to signing of parcel map. Test trench permit(s) require an application with WCHD prior to excavation and inspection

### **Washoe County Water Rights**

4. The following conditions are requirements of the Washoe County Water Rights Coordinator, which shall be responsible for determining compliance with these conditions.

### Contact: Vahid Behmaram, vbehmaram@washoecounty.us

- a. The subject parcel is not near any municipal, quasi-municipal or private water delivery infrastructure; therefore, resulting parcels will rely on Individual Domestic wells as their source of domestic water supply.
- b. Washoe County code requires that the applicant for a parcel map with parcels served by an individual domestic well, to bring forth an approved and recorded "Affidavit of Relinquishment for Domestic Wells" by the Nevada State Engineer's office. The applicant shall complete the relinquishment process with the State Engineer's office and record the approved form with the County Recorder's office and submit a recorded copy to Washoe County as a pre-requisite to approval of their parcel map.
- c. The Relinquishment form is available at the following site: http://water.nv.gov/forms/forms09/Relinquishment09.pdf
- d. Washoe County retains the authority to impose its own review and reject water rights which do not comply with Washoe County code and area plans. Therefore, a preview of water rights intended to support the project (prior to relinquishment process) will be helpful for both the applicant and Washoe County staff.
- e. The ground water rights subject to relinquishment MAY NOT be supplemental ground water which supplement primary surface water rights.
- f. The amount of water rights necessary is 2.00 acre-feet of ground water rights per newly created parcel. The original parcel is deemed exempt from the relinquishment process. In the way of an example, if one parcel is subdivided into a total of 4, there are 3 newly created parcels and one existing or remains thereof. This parcel map will create 3 newly created parcels which will require the relinquishment of 6.00 acre-feet of ground water rights.
- g. The water rights must be in good standing with the State of Nevada, with current title. The water rights must be from the same hydrographic basin as the lands subject to the parcel map and comply with the appropriate area plan.

### **Washoe County Parks Department**

5. The following conditions are requirements of Washoe County Parks Program, which shall be responsible for determining compliance with these conditions.

### Contact: Sophia Kirschenman, skirschenman@washoecounty.us

- a. In conformance with the recreational opportunities maps in the South Valleys Area Plan and Southeast Truckee Meadows Area Plan, the applicant shall provide a 20'-wide non-motorized, public trail easement along the northern and eastern boundary of the parcel currently identified as APN 017-410-38. This will ensure that connectivity is maintained between the two neighboring Bureau of Land Management parcels located to the northeast and northwest of the subject site and the common open space parcel bordering the eastern/southeastern portion of the subject site, as consistent with Recreational Resource Goal 6.2 in the Open Space and Natural Resource Management Plan.
- b. Pursuant to the Cultural Resources Map included in the Washoe County Open Space and Natural Resource Management Plan (OSNRMP), the subject site is located in an area with known cultural resources. These resources shall be documented and/or conserved should they be identified or discovered when these lots are developed. A note shall be included on the final map that states: Should any Native American artifact, cairn or grave be discovered during site development, work shall temporarily be halted at the specific site and the Sheriff's Office as well as the Nevada State Historic Preservation Office (SHPO) of the Department of Conservation and Natural Resources shall be immediately notified per NRS 383.170.

### **Truckee Meadows Fire Protection District**

6. The following conditions are requirements of Truckee Meadows Fire Protection District, which shall be responsible for determining compliance with these conditions.

Contact: Dale Way, dway@tmfpd.us

a. The Truckee Meadows Fire Protection District (TMFPD) will require that this project meet the requirements of Washoe County Code 60 to include infrastructure, access, and water for fire suppression.

\*\*\* End of Conditions \*\*\*



# COMMUNITY SERVICES DEPARTMENT Engineering and Capital Projects

1001 EAST 9<sup>TH</sup> STREET RENO, NEVADA 89512 PHONE (775) 328-3600 FAX (775) 328.3699

### INTEROFFICE MEMORANDUM

### **PARCEL MAP REVIEW**

DATE: December 31, 2020

TO: Dan Cahalane, Planner - Department of Community Services

FROM: Wayne Handrock, PLS, Engineering and Capital Projects Division

SUBJECT: Parcel Map for: Pleasant Valley Ranch 1

Parcel Map Case No.: WTPM20-0014

APN: 017-410-38

Review Date: December 11, 2020

The Engineering and Capital Projects Division has reviewed the subject parcel map and the following conditions must be successfully completed prior to final approval of this application by the Division.

- 1. Comply with the conditions of the Washoe County technical check for this map.
- 2. Complete the Surveyor's Certificate.
- 3. Add the following note to the final map; "For each parcel created by this final map, access roadway and drainage improvements meeting the requirements of Washoe County Development Code are required with said improvements to be included within an approved residential building permit. Said improvements shall include minimum 20' wide gravel roadway able to support emergency vehicle travel with appurtenant drainage improvements".
- 4. All boundary corners must be set.
- 5. Place a note on the map stating that the natural drainage will not be impeded.
- 6. Add a Security Interest Holder's Certificate to the map if applicable.
- 7. Grant 20 foot wide private drainage easement for the existing drainage ditch that crosses through lots 1 through 4.
- 8. Grant a 50 foot wide access and public utility easement (for Chance Lane) along the south side of parcel 4.







Memo to: Dan Cahalane, Planner

Subject: Parcel Map Case No.: WTPM20-0014

Date: December 31, 2020

Page: 2

9. Grant easements for snow storage and signage.

- 10. Prior to final map approval, the following preliminary designs meeting the requirements of Washoe County Development Code Chapter 110 shall be prepared by a licensed engineer and submitted to Washoe County Engineering for review:
  - a. Preliminary design of access roadway and drainage improvements to each proposed parcel with associated access/drainage easements shown on the final map. The preliminary design shall include minimum 20' wide gravel roadway able to support emergency vehicle travel with appurtenant drainage improvements. Preliminary design drawings shall include, but not limited to, existing ground contours (2' maximum interval), finished grade contours, extents of cut/fill slopes, roadway profile with grades (14% max), roadway cross section, culvert locations, and drainage improvements to perpetuate existing drainage patterns.
  - b. Preliminary lot grading plan for each parcel {OR IDENTIFY SPECIFIC PARCELS} to determine a buildable site is available. Preliminary lot grading plan shall include existing ground contours (2' maximum interval), finished grade contours, extents of cut and fill slopes, and drainage improvements needed to perpetuate existing and proposed drainage.
- 11. Add the following note to the final map; "For each parcel created by this final map, access and drainage improvements meeting the requirements of Washoe County Development Code are required with said improvements to be included within an approved residential building permit.
- 12. Add the following note to the map; "All properties, regardless if they are located within or outside of a FEMA designated flood zone, may be subject to flooding. The property owner is required to maintain all drainage easements and natural drainages and not perform or allow unpermitted and unapproved modifications to the property that may have detrimental impacts to surrounding properties."



December 4, 2020

Washoe County Community Services Planning and Development Division PO Box 11130 Reno, NV 89520-0027

RE: Pleasant Valley Ranch Estates PM 1 & 2; 017-410-38 & 39

Parcel Map; WTPM20-0014 & 15

Dear Washoe County Staff:

The following conditions are requirements of the Washoe County Health District, Environmental Health Division, which shall be responsible for determining compliance with these conditions.

### **Contact Name - David Kelly**

a) Washoe County Health District (WCHD) requires a test trench to be completed on each proposed parcel. Test trench reports must be provided prior to signing of parcel map. Test trench permit(s) require an application with WCHD prior to excavation and inspection.

If you have any questions or would like clarification regarding the foregoing, please contact Dave Kelly, EHS Supervisor at dakelly@washoecounty.us regarding all Health District comments.

Sincerely,

Dave Kelly, REHS EHS Supervisor

Environmental Health

Washoe County Health District





# COMMUNITY SERVICES INTEGRITY COMMUNICATION SERVICE

P.O. Box 11130 Reno, Nevada 89520-0027 Phone: (775) 328-3600 Fax: (775) 328-3699

December 29, 2020

TO: Dan Cahalane, Planner, CSD, Planning & Development Division

FROM: Vahid Behmaram, Water Management Planner Coordinator, CSD

SUBJECT: Tentative Parcel Map Case Number WTPM20-0014 (Pleasant Valley Ranch 1).

# **Project description:**

The applicant is proposing to approve the division of a  $\pm 20$  acres into four separate 5-acre parcels.

The property is located at 16100 Rocky Vista Road (Southern terminus of Rocky Vista Road), Assessor's Parcel Number: 017-410-38.

The Community Services Department (CSD) recommends approval of this project with the following Water Rights conditions:

- 1) The subject parcel is not near any municipal, quasi-municipal or private water delivery infrastructure; therefore, resulting parcels will rely on Individual Domestic wells as their source of domestic water supply.
- 2) Washoe County code requires that the applicant for a parcel map with parcels served by an individual domestic well, to bring forth an approved and recorded "Affidavit of Relinquishment for Domestic Wells" by the Nevada State Engineer's office. The applicant shall complete the relinquishment process with the State Engineer's office and record the approved form with the County Recorder's office and submit a recorded copy to Washoe County as a pre-requisite to approval of their parcel map.
- 3) The Relinquishment form is available at the following site: http://water.nv.gov/forms/forms09/Relinquishment09.pdf
- 4) Washoe County retains the authority to impose its own review and reject water rights which do not comply with Washoe County code and area plans. *Therefore, a preview of water rights intended to support the project (prior to relinquishment process) will be helpful for both the applicant and Washoe County staff.*
- 5) The ground water rights subject to relinquishment MAY NOT be supplemental ground water which supplement primary surface water rights.
- 6) The amount of water rights necessary is 2.00 acre-feet of ground water rights per newly created parcel. The original parcel is deemed exempt from the relinquishment process. In the way of an example, if one parcel is subdivided into a total of 4, there are 3 newly



# COMMUNITY SERVICES INTEGRITY COMMUNICATION SERVICE

P.O. Box 11130 Reno, Nevada 89520-0027 Phone: (775) 328-3600 Fax: (775) 328-3699

**EXHIBIT D** 

created parcels and one existing or remains thereof. This parcel map will create 3 newly created parcels which will require the relinquishment of 6.00 acre-feet of ground water rights.

7) The water rights must be in good standing with the State of Nevada, with current title. The water rights must be from the same hydrographic basin as the lands subject to the parcel map and comply with the appropriate area plan.



# COMMUNITY SERVICES DEPARTMENT Regional Parks and Open Space

1001 EAST 9<sup>TH</sup> STREET RENO, NEVADA 89520-0027 PHONE (775) 328-3600 FAX (775) 328.3699

TO: Dan Cahalane, Planner

FROM: Sophia Kirschenman, Park Planner

DATE: December 3, 2020

SUBJECT: Tentative Parcel Map Case Number WTPM20-0014 (Pleasant Valley Ranch 1) &

Tentative Parcel Map Case Number WTPM20-0015 (Pleasant Valley Ranch 2)

I've reviewed Tentative Parcel Map Case Number WTPM20-0014 and WTPM20-0015 (Pleasant Valley Ranch 1 & 2) on behalf of the Washoe County Regional Parks and Open Space Program (Parks Program) and have prepared the following comments:

The proposed parcel maps would reconfigure two existing ±20-acre lots into eight ±5-acre lots. The parcels in question are located in Pleasant Valley. There are a number of existing social trails on the site (see photos below), primarily used for hiking, biking and horseback riding, although it should be noted that tire tracks and shell casings indicate that the site has also been used for illegal shooting and off-highway vehicle use. Public lands managed by the Bureau of Land Management (BLM) are located kitty-corner to the subject site to the northwest and northeast. There is also a large swath of BLM land located ±0.5 mile to the east. These public lands provide excellent recreational opportunities to residents of the area and the broader community. Additionally, the parcel (APN 017-510-38) that borders the eastern boundary of Pleasant Valley Ranch 2 is a common area owned and managed by the Majestic Ranch Estates Homeowners Association. There is a blanket pedestrian access easement over all common areas in that subdivision, including the parcel to the east of Pleasant Valley Ranch 2.

Photo 1: Existing access road/social trail looking west along the northern property boundary from Rocky Vista Road.









Memo to: Dan Cahalane

Subject: WTPM20-0014 and WTPM20-0015

Date: December 3, 2020

Page: 2



Photo 2: Existing social trail along the eastern property boundary of the subject site looking north.

Most of the subject site is located within the South Valleys Planning Area, but a small portion is located within the Southeast Truckee Meadows Planning Area. Both area plans contain a recreational opportunities map that identifies proposed trail alignments that traverse the subject site, including both a north-south and east-west trail alignment. The east-west alignment would connect the two BLM parcels and the north-south alignment would provide connectivity to the parcel managed by the neighboring HOA. Additionally, Recreational Resource Goal 6.2 in the Washoe County Open Space and Natural Resource Management Plan (OSNRMP) states: Require public access easements from subdivisions that are adjacent to public lands.

Finally, the site is in an area with known cultural resources that should be documented and/or conserved when the properties are developed, as consistent with requirements from the Nevada State Historic Preservation Office under the Nevada Revised Statutes. Based on the trail alignments identified in the area plans, OSNRMP policies, existing social trails on site, and proximity to public lands, Parks Program staff have determined that it is crucial to maintain public access through the property. Given these considerations, the Parks Program requires the following conditions of approval:

### Conditions of Approval:

1. In conformance with the recreational opportunities maps in the South Valleys Area Plan and Southeast Truckee Meadows Area Plan, the applicant shall provide a 20'-wide non-motorized, public trail easement along the northern and eastern boundary of the parcel currently identified as APN 017-410-38. This will ensure that connectivity is maintained

Memo to: Dan Cahalane

Subject: WTPM20-0014 and WTPM20-0015

Date: December 3, 2020

Page: 3

between the two neighboring Bureau of Land Management parcels located to the northeast and northwest of the subject site and the common open space parcel bordering the eastern/southeastern portion of the subject site, as consistent with Recreational Resource Goal 6.2 in the Open Space and Natural Resource Management Plan.

2. Pursuant to the Cultural Resources Map included in the Washoe County Open Space and Natural Resource Management Plan (OSNRMP), the subject site is located in an area with known cultural resources. These resources shall be documented and/or conserved should they be identified or discovered when these lots are developed. A note shall be included on the final map that states: Should any Native American artifact, cairn or grave be discovered during site development, work shall temporarily be halted at the specific site and the Sheriff's Office as well as the Nevada State Historic Preservation Office (SHPO) of the Department of Conservation and Natural Resources shall be immediately notified per NRS 383.170.

# Washoe County Development Application

Your entire application is a public record. If you have a concern about releasing personal information, please contact Planning and Building staff at 775.328.6100.

Project Information		Staff Assigned Case No.:		
Project Name: 1st PARCE	L MAP FOR PLE	ASANT VALLEY RANCH	I ESTATES LLC	
Project PARCEL MAP				
Project Address: 16100 ROCK	Y VISTA RD & 1221 C	HANCE LN		
Project Area (acres or square fe				
Project Location (with point of r	eference to major cross	s streets AND area locator):		
Chance Lane				
Assessor's Parcel No.(s):	Parcel Acreage:	Assessor's Parcel No.(s):	Parcel Acreage:	
017-410-38	20			
017-410-39	20			
Indicate any previous Wash Case No.(s).	oe County approval	s associated with this applica	tion:	
Applicant In	formation (attach	additional sheets if neces	sary)	
Property Owner:		Professional Consultant:		
Name: PLEASANT VALLEY RA	ANCH ESTATES LLC	Name: MICHAEL TALONEN		
Address: 301 FLINT ST		Address: 15506 QUICKSILVER	R DR	
RENO, NV	Zip: 89501	RENO, NV	Zip: 89511	
Phone:	Fax:	Phone: 775-544-7817	Fax: 775-677-84	
Email: hcf2008@live.com		Email: MSTSURVEYING@HOTMAIL.COM		
Cell:	Other:	Cell:	Other:	
Contact Person: Harry C Fry		Contact Person: MICHAEL TAI	LONEN	
Applicant/Developer:		Other Persons to be Contac	ted:	
Name: Harry C Fry		Name: MIKE TALONEN		
Address: 301 FLINT ST		Address: 15506 QUICKSILVER DR		
RENO, NV	Zip: 89501	RENO, NV	Zip: 89511	
Phone: 775-233-3963	Fax:	Phone: 775-544-7817	Fax: 775-6777-&	
Email: mtownsell@hotmail.com		Email: MSTSURVEYING@HOT	TMAIL.COM	
Cell: 775-233-3963	Other:	Cell: 775-544-7817	Other:	
Contact Person: Harry C Fry		Contact Person: MIKE TALONI	ΞN	
	For Office	Use Only		
Date Received:	Initial:	Planning Area:		
County Commission District:		Master Plan Designation(s):		
CAB(s):		Regulatory Zoning(s):		

# Property Owner Affidavit

Applicant Name: \_

The receipt of this application at the time of submittal does not guarantee the application complies with all requirements of the Washoe County Development Code, the Washoe County Master Plan or the applicable area plan, the applicable regulatory zoning, or that the application is deemed complete and will be processed.
STATE OF NEVADA )
COUNTY OF WASHOE )
A I
HARRY C. Fry
(please print name)
being duly sworn, depose and say that I am the owner* of the property or properties involved in this application as listed below and that the foregoing statements and answers herein contained and the information herewith submitted are in all respects complete, true, and correct to the best of my knowledge and belief. I understand that no assurance or guarantee can be given by members of Planning and Building.
(A separate Affidavit must be provided by each property owner named in the title report.)
Assessor Parcel Number(s): 017-410-38 & 017-410-39
// // // // // // // // // // // // //
Printed Name Marry C. Fry
Signed
Address 761 Green brae Dr.
Sparks, NV. 8943
Subscribed and sworn to before me this    9th day of November , 2020. (Notary Stamp)
DANIEL R. JOHNSON
Notary Public - State of Nevada
Notary Public in and for said county and state  APPT. NO. 19-4324-02
My commission expires: 09 Aug 2023
*Owner refers to the following: (Please mark appropriate box.)
□ Owner
<ul> <li>Corporate Officer/Partner (Provide copy of record document indicating authority to sign.)</li> </ul>
Dower of Attorney (Provide copy of Power of Attorney.)
<ul> <li>Owner Agent (Provide notarized letter from property owner giving legal authority to agent.)</li> </ul>
Property Agent (Provide copy of record document indicating authority to sign.)
□ Letter from Government Agency with Stewardship

		Expla	anation:
	C.	yes, a	s property contain slopes or hillsides in excess of 15 percent and/or significant ridgelines? (If and this is the second parcel map dividing this property, Article 424, Hillside Development of Vashoe County Development Code will apply.)
		0	Yes, the Hillside Ordinance applies. No, it does not.
		Expla	anation:
9.	Sur	rveyor	•
	N	lame	PLEASANT VALLEY RANCH ESTATES LLC
	A	ddress	s 301 FLINT ST

775-544-7817

775-677-8408

19567

Phone

Nevada PLS#

Fax

	Water System Type:					
	Individual wells					
	☐ Private water	Provider:				
	☐ Public water	Provider:				
b.	Available:					
A Touris	■ Now	☐ 1-3 years		☐ 3-5 years	D 5+ years	
C.	If a public facility is a larger of the larg	am and not availab			-	50
. W	/hat is the nature and tir	ning of sewer serv	ices nece	ssary to accommod	ate the proposed wa	iver?
a.	Sewage System Type	<b>9</b> :				
	Individual seption	C				
	☐ Public system	Provider:	One standard and s			
b.	Available:					
	■ Now	■ 1-3 years	podłopie na azoni imane su mu prioritym upić nie na iniciai najmo	☐ 3-5 years	☐ 5+ years	Havatalarkovatoro-foliotzaktórásokovatoroateten erepe
C.	Washoe County Cap	ital Improvements	Program	project?		atte ett an ett ett ett ett ett ett ett ett ett et
0.			In			
	Q Yes			No		
d.	If a public facility is a larger of the larg	am and not availal service. If a private	ble, pleas e system	se describe the fund is proposed, please	ding mechanism for	ensuring
	NA					
PI		any of the followin	o natural	resources are relate	ed to the proposed w	aiver
	lease describe whether	-	-		ed to the proposed w	aiver:
	lease describe whether Property located in the	-	-	1?	ed to the proposed w	aiver:
	lease describe whether	-	floodplair	1?	ed to the proposed w	aiver:
	lease describe whether Property located in the	-	floodplair	1?	ed to the proposed w	aiver:
	lease describe whether Property located in the Yes	-	floodplair	1?	ed to the proposed w	aiver:
a.	lease describe whether Property located in th  Yes  Explanation:	ain wetlands? (If	floodplair yes, pleave on the	No  ase attach a preli	minary delineation	map and
a.	lease describe whether Property located in the Yes  Explanation:  ZONE X  Does property contacted in the con	ain wetlands? (If	floodplair yes, pleave on the	No  ase attach a preli	minary delineation	map and

6. Please describe the source and timing of the water facilities necessary to serve the proposed waiver.

# Parcel Map Waiver Application Supplemental Information

(All required information may be separately attached)

1.	Identify the	public a	agency or	utility fo	r which t	the par	cel is	being	created:
----	--------------	----------	-----------	------------	-----------	---------	--------	-------	----------

N	A	
a.	If a utility, is it Public Utility Commission (PUC	C) regulated?
	☐ Yes	■ No

2. What is the location (address or distance and direction from nearest intersection)?

# 16100 ROCKY VISTA RD & 1221 CHANCE LN

a. Please list the following:

APN of Parcel	Land Use Designation	Existing Acres
017-410-38	MDS / MDR	20 ACRES
017-410-39	MDR / LDS / GR	20 ACRES

# 3. Please describe:

a. The existing conditions and uses located at the site:

# SINGLE FAMILY RESIDENCE

b. The existing conditions and uses in the vicinity to the north, south, east and west (i.e. vacant land, roadways, buildings, etc.):

North	SINGLE FAMILY RESIDENCE
South	SINGLE FAMILY RESIDENCE
East	SINGLE FAMILY RESIDENCE
West	SINGLE FAMILY RESIDENCE

4. What are the proposed lot standards?

	Parcel 1	Parcel 2	Parcel 3	Parcel 4
Proposed Minimum Lot Area	5 AC	5 AC	5 AC	5 AC
Proposed Minimum Lot Width	250	250	250	250

# 5. Utilities:

a.	Sewer Service	SEPTIC
b.	Electrical Service/Generator	NV ENERGY
C.	Water Service	WELL

NA		
Have you reviewed you incorporated th	the revegetation plan with the Washoe Storey Conservation District? If yes, heir suggestions?	nave
NO		
Survoyor.		
Surveyor:	DI EASANT VALLEY RANCH ESTATES LLC	
Name	PLEASANT VALLEY RANCH ESTATES LLC	
Name Address	301 FLINT ST	
Name Address Phone	301 FLINT ST 775-544-7817	
Name Address Phone Cell	301 FLINT ST 775-544-7817 775-544-7817	
Name Address Phone	301 FLINT ST 775-544-7817	

19.	How many cubic yards of material are you exporting or importing? If exporting of material is anticipated, where will the material be sent? If the disposal site is within unincorporated Washoe County, what measures will be taken for erosion control and revegetation at the site? If none, how are you balancing the work on-site?
	NA
20.	Can the disturbed area be seen from off-site? If yes, from which directions, and which properties or roadways? What measures will be taken to mitigate their impacts?
	NA
21.	What is the slope (Horizontal/Vertical) of the cut and fill areas proposed to be? What methods will be used to prevent erosion until the revegetation is established?
	NA
22.	Are you planning any berms and, if so, how tall is the berm at its highest? How will it be stabilized and/or revegetated?
	NO
23.	Are retaining walls going to be required? If so, how high will the walls be, will there be multiple walls with intervening terracing, and what is the wall construction (i.e. rockery, concrete, timber, manufactured block)? How will the visual impacts be mitigated?
	NO
24.	Will the grading proposed require removal of any trees? If so, what species, how many, and of what size?
	NO
25.	What type of revegetation seed mix are you planning to use and how many pounds per acre do you intend to broadcast? Will you use mulch and, if so, what type?
	NA

12.	Does property contain geologic hazards such as active faults; hillside or mountainous areas; is it subject to avalanches, landslides, or flash floods; is it near a water body, stream, Significant Hydrologic Resource as defined in Article 418, or riparian area such as the Truckee River, and/or an area of groundwater recharge							
		Yes		No	If yes, include a separate set of attachments and maps.			
13.	Does the tentative parcel map involve common open space as defined in Article 408 of the Washoe County Development Code? (If so, please identify all proposed non-residential uses and all the open space parcels.)?							
		Yes	Ø	No	If yes, include a separate set of attachments and maps.			
14.					osed, will the community be gated? If so, is a public trail system easement division?			
	NO							
15.					policies of the adopted area plan in which the project is located that require policies and how does the project comply.			
		Yes	Ø	No	If yes, include a separate set of attachments and maps.			
16.					area plan modifiers in the Development Code in which the project is located If so, which modifiers and how does the project comply?			
	NA							
17.					rticle 418, Significant Hydrologic Resources? If yes, please address Specia ithin Section 110.418.30 in a separate attachment.			
		Yes		No	If yes, include a separate set of attachments and maps.			
ma s					Grading			
(1) bui imp cut yar per pro roa dra for	Distuict dings orted or ya dis to mane dings wings wings a special property of the control of th	and in and pards of contents o	rea e lands laced earth cavat hen s any of dis	caping as fill to be ed, who structured to be mit for a sciosed mi	ing additional questions if the project anticipates grading that involves ing twenty-five thousand (25,000) square feet not covered by streets; (2) More than one thousand (1,000) cubic yards of earth to be I in a special flood hazard area; (3) More than five thousand (5,000) imported and placed as fill; (4) More than one thousand (1,000) cubic ether or not the earth will be exported from the property; or (5) If a re will be established over four and one-half (4.5) feet high. If your endowed earth you shall either provide a preliminary grading and review OR if these criteria are exceeded with the final construction at the Tentative Parcel Map Application, you shall be required to apply grading and you will be delayed up to three months, if approved.  In material are you proposing to excavate on site?			

b.	Available:								
	Nov			1-3 year	S			3-5 years	☐ 5+ years
C.	Washoe 0	County Cap	ital Impro	ovements	s Progr	am p	rojec	t?	
	☐ Yes						No		
	-			unitrasco promutente e promutenti de esta de e					
Wh	Vhat sewer services are necessary to accommodate the proposed tentative parcel map?								
a. Sewage System Type:									
	Indi	vidual septi	С	entranskingspress miner stanformistis militer	*****	agazine ad anni arressambine della	мациональнующигован		
	D Pub	lic system	Provid	der:					
b.	Available:								
	■ Nov	V		1-3 yea	rs			3-5 years	☐ 5+ years
C	Washoe (	County Cap	ital Impro	ovement	s Progr	am r	oroiec	:t?	
-	☐ Yes	Water would draw the same and t					No		
	L 165			used a same resolution of the contract of the		400	INO		
rec	quired: Permit #	are the typ	NA Y					e-feet per year	le should dedication be
-	. Certificate	o #	IVA					e-feet per year	
-	Surface (				acre-feet per year				
-	. Other, #			CANCULATION IN CLEASE OF THE SECTION		acre	e-feet per year		
а.	a. Title of those rights (as filed with the State Engineer in the Division of Water Resources of the Department of Conservation and Natural Resources):								
1	IA	LIA LICENS CONTACTO AND AND COMPANION AND AND AND AND AND AND AND AND AND AN	and the first of the second decreases of the second decreases and the second decreases and the second decreases		200 200 NEO CONTRACTOR				
de	Does the property contain wetlands? (If yes, please attach a preliminary delineation map and describe the impact the proposal will have on the wetlands. Impacts to the wetlands may require a permit issued from the U.S. Army Corps of Engineers.)								
C	Yes	☑ No	If yes,	include a	a separ	ate s	et of	attachments and r	naps.
ye	s, and this		nd parce	el map di	viding				significant ridgelines? (It
V	] Yes	□ No	If yes,	include a	a sepai	rate s	set of	attachments and r	naps.
dectorway									

# Tentative Parcel Map Application Supplemental Information

(All required information may be separately attached)

1. What is the location (address or distance and direction from nearest intersection)?

# 16100 ROCKY VISTA RD & 1221 CHANCE LN

a. Please list the following:

APN of Parcel	Land Use Designation	Existing Acres
017-410-38	MDS / MDR	20 ACRES
017-410-39	MDR / LDS / GR	20 ACRES

2. Please describe the existing conditions, structures, and uses located at the site:

# SINGLE FAMILY RESIDENCE & VACANT

3. What are the proposed lot standards?

	Parcel 1	Parcel 2	Parcel 3	Parcel 4
Proposed Minimum Lot Area	5 AC	5 AC	5 AC	5 AC
Proposed Minimum Lot Width	250	250	250	250

4. For parcel with split zoning what is the acreage/square footage of each zoning in the new parcels?

	Parcel 1	Parcel 2	Parcel 3	Parcel 4
Proposed Zoning Area				
Proposed Zoning Area				

5. Was the parcel or lot that is proposed for division created (recorded) within the last 5 years? (If yes, public review of the parcel map will be required. See Planning and Building staff for additional materials that are required to be submitted.)

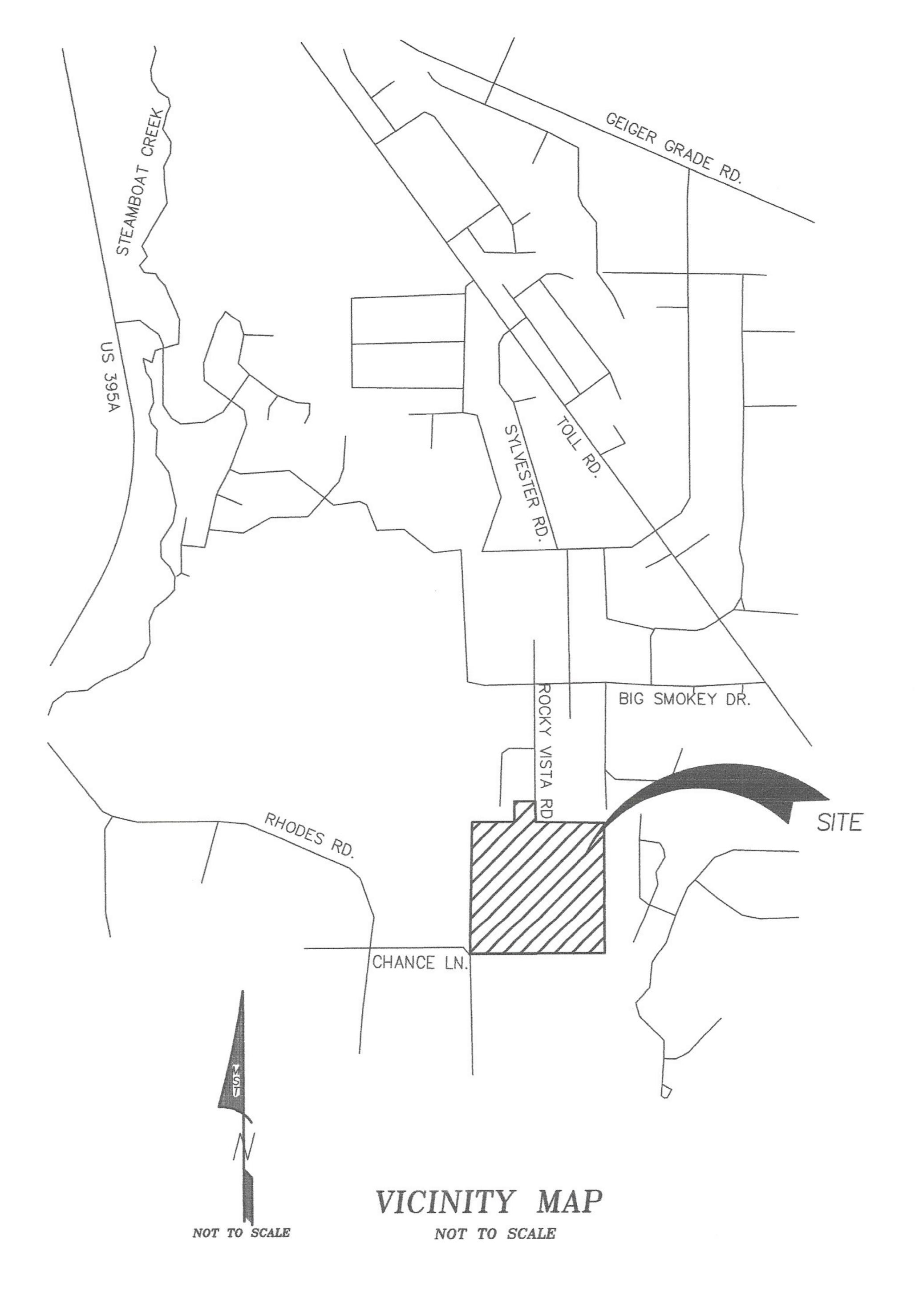
	A.I.
LI Yes	NO

6. Utilities:

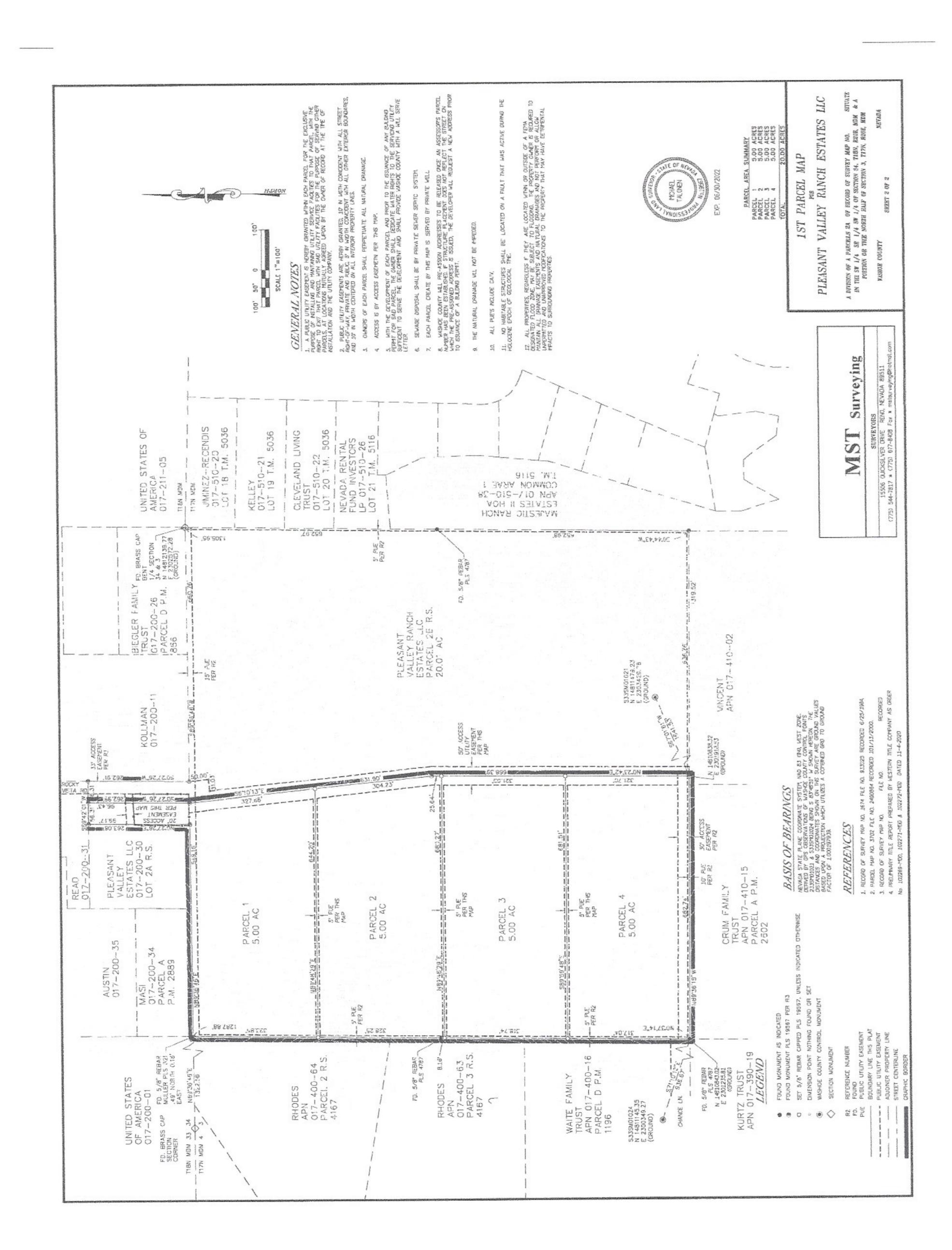
a.	Sewer Service	SEPTIC
b.	Electrical Service/Generator	NV ENERGY
C.	Water Service	WELL

- 7. Please describe the source of the water facilities necessary to serve the proposed tentative parcel map:
  - a. Water System Type:

-	Individual wells							
unistant project in the second	Private water	Provider:						
patronine commented	Public water	Provider:						



UTILITY COMPANIES" CERTIFICATES  THE UTILITY EASENENTS SHOWN ON THE PLAT HAVE BEEN OFFICED, ACCEPTED AND APPRIOUD BY THE UNCEPSIONED UTILITY COMPANIES. ALL PUBLIC UTILITY EASENENTS WILLDE: DTV.  BY:	SEPRA PACIFIC POWER COMPANY, C.B.A. NV ENERGY  BY:	NEVADA BELL TELEPHONE COMPANY, D.B.A. ATAT NEVADA  BY:	CHARTER COMMUNICATIONS  CHARTER COMMUNICATIONS		DIRECTOR OF PLANNING AND DEVELOPING CERTIFICATE  THE FRUIT PARCEL MAP CASE NO.  REFERENCE, AND THOSE CONDITIONS HAVE BEEN SATISFED FOR RECORDATION OF THIS MAP. THE OFFICEN BY THE REFERENCE, AND THOSE CONDITIONS HAVE BEEN SATISFED FOR RECORDATION OF THIS MAP. THE OFFICEN BY THE REPRESENCE AND THOSE CONDITIONS HAVE BEEN SATISFED FOR RECORDANCE WITH NEVADA REVSEI STATUTES CHAPTER 278.  THIS FAME, MAP IS APPRIOUED AND ACCEPTED THIS DAY OF DAY OF RECORDANCE WITH THE NEVADA REVSEID STATUTES STATUTES.  278,471 THROUGH 278,425.	MOURA HAUENSTEIN DIRECTOR OF PLANNING AND DEVELOPING DIVISION		WATER AND SEWER RESOURCE REQUIREMENTS CERTIFICATE  THE PROJECT / DEVELOPMENT DEPOTED ON THIS HAP IS IN CONFORMANCE WITH THE PROVISONS OF ARTICLE 422 OF WASHOE COUNTY CHAPTER 110 OFFICE ODES.	WASHOE COLINIY CONNENT STRICES DEPARTMENT	FIE NO.	FOR POR SECTION OF STATES OF SECTION OF SECTION OF SECTION OF SECTION OF SECTION OF STREET 1 OF 2
SE S			STATESTER RO.	BIG SMOKEY DR.  SITE  SITE	NOT TO SCALE		SURVEYORIS CERTIFY THAT:  1. THE PLAT REPRESENTS THE RESULTS OF A SURVEY CONDUCTED UNDER THE OFFICE SUPERVISOR AT THE RESULTS OF A SURVEY CONDUCTED UNDER	BENG STUNTE N THE SW 1. A A PORTION OR THE NORTH COPIE FROM NOVEMEN APPLICABLE STATUTES OF TH ON THE DATE THAT THE GOV	A THE MONUMENTS DEPOTED ON THE FLAT ARE OF THE CHARACTER SHOWN AND ACCOUNT THE POSITIONS NEICATED, AND ARE OF SUFFICIENT CHARBUTY.  MONUMENT THE POSITIONS NEICATED, AND ARE OF SUFFICIENT CHARBUTY.	OF E	SURVEYORS  19506 QUCKBLVER DRVE FEND, REVADA 89911  (175) 544-7917 # (775) 677-8408 Fox # mstruvsyrg@rotmox.com
OWNER'S CERTIFICATE	THE B TO CENTY THAT THE UNDERSONED, PLEASANT VALLEY RANCH ESTATES LLC IS THE OWIER OF THE TRACT OF LAND REPRESENTED ON THE PLAT AND HAS CONSENTED TO THE PREPARATION AND RECORDATION OF THE PLAT AND THAT THE SAME IS EXECUTED IN CONFLUENCE WITH AND SUBJECT TO THE PHOYNGONS OF ARES. CHAPTER 278 THE PLATE UTLITY EASEPENTS AS SHOWN PERFON ARE HEREBY GRANTED. HEREBY GRANTS TO ALL PUBLIC UTLITES AND WASHOE COUNTY PERMANNENT EASEFENTS SHOWN ON THIS PLAT.	HARRY C. FRY / MANAGNO POPER PLEASANY VALLEY RANCH ESTATES LLC	STATE OF  COUNTY OF  WHE DAY OF DAY OF 2021, HARTY C. FRY MANGAG NEYBER OF PLEASANT VALLEY RANCH ESTATES LLC, DID FERSONALLY APPEAR BEFORE PE AND UPON GATH ON DEPOSE AND SAY THAT HE EXECUTED THE ABOVE RETRIEVENT IN WITHESS WAEREOF, I FEREINTO SET HY HAND AND AFFIR MY OFFICIAL SEAL ON THE DATE AND YEAR FRIST ABOVE MATTER.	MY COMMSSION EXPRES:	TAX CERTIFICATE  THE UNERSORED HEREBY CERTIFIES THAT ALL PROPERTY TAXES ON THE LAND SHOWN HEREON FOR THE ESCAL YEAR HAVE BEEN PAID AND THAT THE FULL AMOUNT OF ANY DEFERRED PROPERTY TAXES FOR THE CONVERSION OF THE PROPERTY FROM ASRCALTURAL USE HAS BEEN PAID HUBSIANY TO THE SELFER.  APPLE 017-410-38  WASHOE COUNTY THEASURER	DEPUTY	NAVÆ TI7LE		DISTRICT BOARD OF HEALTH CERTIFICATE  THE MAP IS APPROVED BY THE MASHOE COUNTY DISTRICT BOARD OF HEALTH THIS APPROVAL CONCERNS SERVACE DISPOSAL, WATER POLITION, WATER QUALITY AND WATER SUPPLY FACURES. THE MAP HAS BERVACES CIVEDON OF THE WASHOE COUNTY HEALTH DISTRICT.	FOR THE DISTRICT BOARD OF HEALTH	



# **EXHIBIT A**

# LEGAL DESCRIPTION

# PARCEL 1:

ALL THAT CERTAIN REAL PROPERTY SITUATED IN SOUTH WEST (SW) 1/4 OF THE SOUTH EAST (SE) 1/4 OF THE SOUTH WEST (SW) 1/4 OF SECTION 34, TOWNSHIP 18 NORTH, RANGE 20 EAST M. D. B. & M. & THE NORTH (N) 1/2 OF SECTION 3, TOWNSHIP 17 NORTH, RANGE 20 EAST M. D. B. & M. IN THE COUNTY OF WASHOE, STATE OF NEVADA, MORE PARTICULARLY DESCRIBED AS FOLLOWS:

A PORTION OF LOT 2, OF RECORD OF SURVEY MAP NO. 1674, FILED JUNE 25, 1984, AS FILE NO. 933025, A PORTION OF PARCELS A & B OF PARCEL MAP NO. 3702, FILED OCTOBER 13, 2000, AS FILE NO. 2490864 IN THE OFFICIAL RECORDS, WASHOE COUNTY, NEVADA, MORE PARTICULARLY DESCRIBED AS FOLLOWS:

# PARCEL 1

BEGINNING AT THE NORTHWEST CORNER OF SAID PARCEL A;

THENCE NORTH 89°36'46" EAST, 549.16 FEET;

THENCE NORTH 00°27'26" EAST, 263.08 FEET;

THENCE NORTH 89°42'01" EAST, 56.31 FEET;

THENCE SOUTH 00°27'26" WEST, 262.99 FEET;

THENCE SOUTH 06°10'13" EAST, 327.66 FEET;

THENCE SOUTH 89°48'29" WEST, 644.20 FEET;

THENCE NORTH 00°37'14" EAST, 323.85 FEET TO THE POINT OF BEGINNING.

CONTAINING 5.00 ACRES, MORE OR LESS.

**BASIS OF BEARINGS:** 

NEVADA STATE PLANE COORDINATE SYSTEM, NAD 83 (94), WEST ZONE.



# **EXHIBIT B**

# LEGAL DESCRIPTION

# PARCEL 2:

ALL THAT CERTAIN REAL PROPERTY SITUATED IN SOUTH WEST (SW) 1/4 OF THE SOUTH EAST (SE) 1/4 OF THE SOUTH WEST (SW) 1/4 OF SECTION 34, TOWNSHIP 18 NORTH, RANGE 20 EAST M. D. B. & M. & THE NORTH (N) 1/2 OF SECTION 3, TOWNSHIP 17 NORTH, RANGE 20 EAST M. D. B. & M. IN THE COUNTY OF WASHOE, STATE OF NEVADA, MORE PARTICULARLY DESCRIBED AS FOLLOWS:

A PORTION OF LOT 2, OF RECORD OF SURVEY MAP NO. 1674, FILED JUNE 25, 1984, AS FILE NO. 933025, A PORTION OF PARCELS A & B OF PARCEL MAP NO. 3702, FILED OCTOBER 13, 2000, AS FILE NO. 2490864 IN THE OFFICIAL RECORDS, WASHOE COUNTY, NEVADA, MORE PARTICULARLY DESCRIBED AS FOLLOWS:

COMMENCING AT THE NORTHWEST CORNER OF SAID PARCEL A; THENCE SOUTH 00°37'14" WEST, 323.85 FEET TO THE POINT OF BEGINNING;

THENCE NORTH 89°48'29" EAST, 644.20 FEET;

THENCE SOUTH 06°10'13" EAST, 304.23 FEET;

THENCE SOUTH 00°23'42" WEST, 25.64 FEET;


THENCE SOUTH 89°48'29" WEST, 680.27 FEET;

THENCE NORTH 00°37'14" EAST, 328.25 FEET TO THE POINT OF BEGINNING.

CONTAINING 5.00 ACRES, MORE OR LESS.

BASIS OF BEARINGS:

NEVADA STATE PLANE COORDINATE SYSTEM, NAD 83 (94), WEST ZONE.



# **EXHIBIT C**

# LEGAL DESCRIPTION

# PARCEL 3:

ALL THAT CERTAIN REAL PROPERTY SITUATED IN SOUTH WEST (SW) 1/4 OF THE SOUTH EAST (SE) 1/4 OF THE SOUTH WEST (SW) 1/4 OF SECTION 34, TOWNSHIP 18 NORTH, RANGE 20 EAST M. D. B. & M. & THE NORTH (N) 1/2 OF SECTION 3, TOWNSHIP 17 NORTH, RANGE 20 EAST M. D. B. & M. IN THE COUNTY OF WASHOE, STATE OF NEVADA, MORE PARTICULARLY DESCRIBED AS FOLLOWS:

A PORTION OF LOT 2, OF RECORD OF SURVEY MAP NO. 1674, FILED JUNE 25, 1984, AS FILE NO. 933025, A PORTION OF PARCELS A & B OF PARCEL MAP NO. 3702, FILED OCTOBER 13, 2000, AS FILE NO. 2490864 IN THE OFFICIAL RECORDS, WASHOE COUNTY, NEVADA, MORE PARTICULARLY DESCRIBED AS FOLLOWS:

COMMENCING AT THE NORTHWEST CORNER OF SAID PARCEL A; THENCE SOUTH 00°37'14" WEST, 652.10 FEET TO THE POINT OF BEGINNING;

THENCE NORTH 89°48'29" EAST, 680.27 FEET;

THENCE SOUTH 00°23'42" WEST, 321.05 FEET;

THENCE NORTH 89°59'48" WEST, 681.51 FEET;

THENCE NORTH 00°37'14" EAST, 318.74 FEET TO THE POINT OF BEGINNING.

CONTAINING 5.00 ACRES, MORE OR LESS.

BASIS OF BEARINGS:

NEVADA STATE PLANE COORDINATE SYSTEM, NAD 83 (94), WEST ZONE.



# EXHIBIT D

# LEGAL DESCRIPTION

# PARCEL 4:

ALL THAT CERTAIN REAL PROPERTY SITUATED IN SOUTH WEST (SW) 1/4 OF THE SOUTH EAST (SE) 1/4 OF THE SOUTH WEST (SW) 1/4 OF SECTION 34, TOWNSHIP 18 NORTH, RANGE 20 EAST M. D. B. & M. & THE NORTH (N) 1/2 OF SECTION 3, TOWNSHIP 17 NORTH, RANGE 20 EAST M. D. B. & M. IN THE COUNTY OF WASHOE, STATE OF NEVADA, MORE PARTICULARLY DESCRIBED AS FOLLOWS:

A PORTION OF LOT 2, OF RECORD OF SURVEY MAP NO. 1674, FILED JUNE 25, 1984, AS FILE NO. 933025, A PORTION OF PARCELS A & B OF PARCEL MAP NO. 3702, FILED OCTOBER 13, 2000, AS FILE NO. 2490864 IN THE OFFICIAL RECORDS, WASHOE COUNTY, NEVADA, MORE PARTICULARLY DESCRIBED AS FOLLOWS:

COMMENCING AT THE NORTHWEST CORNER OF SAID PARCEL A; THENCE SOUTH 00°37'14" WEST, 970.84 FEET TO THE POINT OF BEGINNING;

THENCE SOUTH 89°59'48" EAST, 681.51 FEET;

THENCE SOUTH 00°23'42" WEST, 321.70 FEET;


THENCE NORTH 89°36'18" WEST, 682.74 FEET;

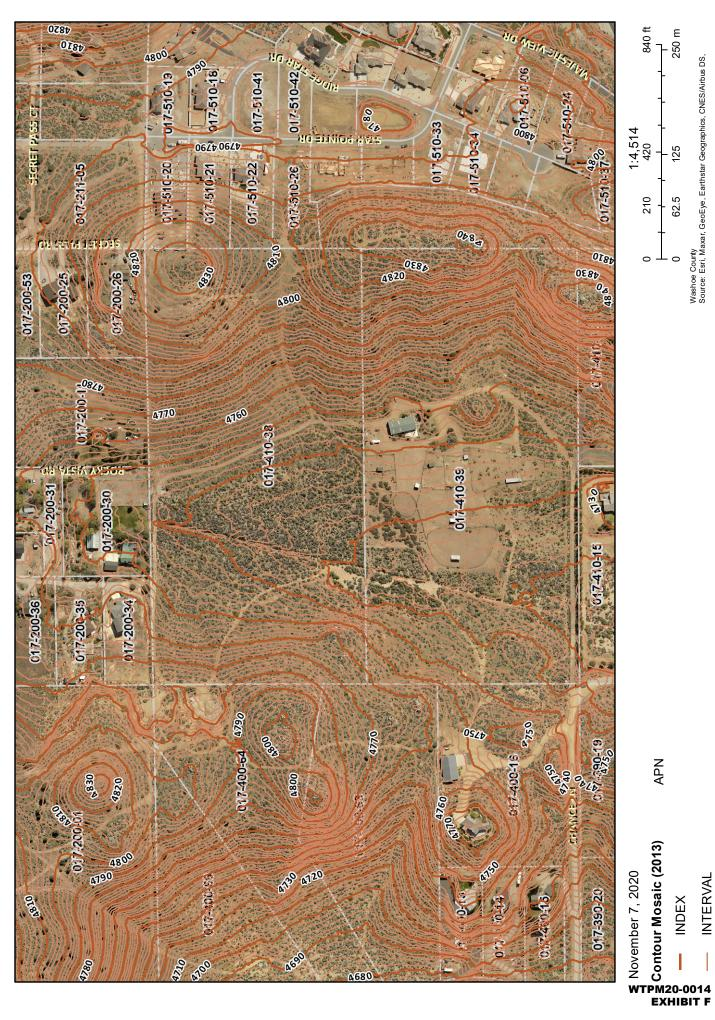
THENCE NORTH 00°37'14" EAST, 317.04 FEET TO THE POINT OF BEGINNING.

CONTAINING 5.00 ACRES, MORE OR LESS.

BASIS OF BEARINGS:

NEVADA STATE PLANE COORDINATE SYSTEM, NAD 83 (94), WEST ZONE.





This information for illustrative puroposes only. Not be used for boundary resolution or location and not intended to be used for measurement, calculation, or delineation. Washoe County Technology Services - Regional Services Division, 1001 E. 9th St, Building C-200, Reno, NV 89512 www.washoecounty.us/gis (775) 328-2345

840 ft

210

APN

250 m

Washoe County Source: Esri, Maxar, GeoEye, Earthstar Geographics, CNES/Airbus DS,

62.5

# A DIVISION OF A PARCELS 2A OF RECORD OF SURVEY MAP NO. SITUATE IN THE SW 1/4 SE 1/4 SW 1/4 OF SECTION 34, T18N, R20E, MDM & A PORTION OR THE NORTH HALF OF SECTION 3, T17N, R20E, MDM PLEASANT VALLEY RANCH ESTATES LLC WATER AND SEWER RESOURCE REQUIREMENTS CERTIFICATE THIS FINAL MAP IS APPROVED AND ACCEPTED THIS DAY OF 20, BY THE DIRECTOR OF THE PLANNING AND DEVELOPMENT DIVISION OF WASHOE COUNTY, NEVADA, IN ACCORDANCE WITH THE NEVADA REVISED STATUTES 278.471 THROUGH 278.4725. THE FINAL PARCEL MAP CASE NO. MEETS ALL APPLICABLE STATUTES, ORDINANCES AND CODE PROVISIONS; IS IN SUBSTANTIAL CONFORMANCE WITH THE TENTATIVE MAP AND ITS CONDITIONS, WHICH ARE INCORPORATED HEREIN BY THIS REFERENCE, AND THOSE CONDITIONS HAVE BEEN SATISFIED FOR RECORDATION OF THIS MAP. THE OFFER(S) OF DEDICATION IS (ARE) REJECTED AT THIS TIME, BUT WILL REMAIN OPEN IN ACCORDANCE WITH NEVADA REVISED STATUTES CHAPTER 278. DIRECTOR OF PLANNING AND DEVELOPING CERTIFICATE 1ST PARCEL MAP THE UTILITY EASEMENTS SHOWN ON THIS PLAT HAVE BEEN CHECKED, ACCEPTED AND APPROVED BY THE UNDERSIGNED UTILITY COMPANIES. ALL PUBLIC UTILITY EASEMENTS INCLUDE CTV. THE PROJECT / DEVELOPMENT DEPICTED ON THIS MAP IS IN CONFORMANCE WITH THE PROVISIONS OF ARTICLE 422 OF WASHOE COUNTY CHAPTER 110 (DEVELOPMENT CODE). TOTAL UTILITY COMPANIES' CERTIFICATES WASHOE COUNTY Diak TELEPHONE COMPANY, D.B.A. AT&T NEVADA MOJRA HAVENSTEIN DIRECTOR OF PLANNING AND DEVELOPING DIVISION WASHOE COUNTY COMMUNITY SERVICES DEPARTMENT SIERRA PACIFIC POWER COMPANY, D.B.A. FILE NO. FILED FOR RECORD AT THE REQUEST OF THIS\_\_\_\_\_ DAY OF 2021, AT\_\_\_\_ MINUTES PAST O'CLOCK\_\_\_.M., OFFICIAL RECORDS OF WASHOE COUNTY, NEVADA SNOL COUNTY RECORDER BY: DEPUTY BY: BY: Surveying SURVEYORS 15506 QUICKSILVER DRIVE RENO, NEVADA 89511 (775) 544-7817 \* (775) 677-8408 Fax \* mstsurveying@hotr **MST** GEIGER GRADE RO. 1. THIS PLAT REPRESENTS THE RESULTS OF A SURVEY CONDUCTED UNDER MY DIRECT SUPERVISION AT THE INSTANCE OF PLEASANT VALLEY RANCH ESTATES LLC. 3. THIS PLAT COMPLIES WITH APPLICABLE STATUTES OF THIS STATE AND ANY LOCAL ORDINANCES IN EFFECT ON THE DATE THAT THE GOVERNING BODY GAVE ITS FINAL APPROVAL, AND THE SURVEY WAS CONDUCTED IN ACCORDANCE WITH CHAPTER 625 OF THE NEVADA ADMINISTRATIVE CODE. 2. THE PROPERTY SURVEYED BEING SITUATE IN THE SW 1/4 SE 1/4 SW 1/4 OF SECTION 34, T18N, R20E, MDM & A PORTION OR THE NORTH HALF OF SECTION 3, T17N, R20E, MDM , MOUNT DIABLO BASE MERIDIAN, COUNTY OF WASHOE, STATE OF NEVADA., AND THE SURVEY WAS COMPLETED ON NOVEMBER 5TH, 2020. 4. THE MONUMENTS DEPICTED ON THE PLAT ARE OF THE CHARACTER SHOWN, AND OCCUPY THE POSITIONS INDICATED, AND ARE OF SUFFICIENT DURABILITY. I, MICHAEL TALONEN, A PROFESSIONAL LAND SURVEYOR LICENSED IN THE STATE OF NEVADA, CERTIFY THAT: 11-9-20 86 VICINITY MAP 06/30/2022 MICHAEL ROCKY VISTA RD. NOT TO SCALE SURVEYOR'S CERTIFICATE CHANCE LN MICHAEL TALONEN STEAMBOAT CREEK THIS IS TO CERTIFY THAT THE UNDERSIGNED, PLEASANT VALLEY RANCH ESTATES LLC IS THE OWNER OF THE TRACT OF LAND REPRESENTED ON THIS PLAT AND HAS CONSENTED TO THE PREPARATION AND RECORDATION OF THIS PLAT AND THAT THE SAME IS EXECUTED IN COMPLIANCE WITH AND SUBJECT TO THE PROVISIONS OF N.R.S. CHAPTER 278. THE PUBLIC UTILITY EASEMENTS AS SHOWN HEREON ARE HEREBY GRANTED. HEREBY GRANTS TO ALL PUBLIC UTILITIES AND WASHOE COUNTY PERMANMENT EASEMENTS SHOWN ON THIS PLAT. ON THIS DAY OF , 2021, HARRY C. FRY MANAGING MEMBER OF PLEASANT VALLEY RANCH ESTATES LLC, DID PERSONALLY APPEAR BEFORE ME AND UPON OATH DID DEPOSE AND SAY THAT HE EXECUTED THE ABOVE INSTRUMENT IN WITNESS WHEREOF, I HEREUNTO SET MY HAND AND AFFIX MY OFFICIAL SEAL ON THE DATE AND YEAR FIRST ABOVE WRITTEN. THIS MAP IS APPROVED BY THE WASHOE COUNTY DISTRICT BOARD OF HEALTH. THIS APPROVAL CONCERNS SEWAGE DISPOSAL, WATER POLLUTION, WATER QUALITY, AND WATER SUPPLY FACILITIES. THIS MAP HAS BEEN FOUND TO MEET ALL APPLICABLE REQUIREMENTS AND PROVISIONS OF THE ENVIRONMENTAL HEALTH SERVICES DIVISION OF THE WASHOE COUNTY HEALTH DISTRICT. THE UNDERSIGNED HEREBY CERTIFIES THAT ALL PROPERTY TAXES ON THE LAND SHOWN HEREON FOR THE FISCAL YEAR HAVE BEEN PAID AND THAT THE FULL AMOUNT OF ANY DEFERRED PROPERTY TAXES FOR THE CONVERSION OF THE PROPERTY FROM AGRICULTURAL USE HAS BEEN PAID PURSUANT TO NRS 361A.265. DISTRICT BOARD OF HEALTH CERTIFICATE DATE DATE OWNER'S CERTIFICATE HARRY C. FRY / MANAGING MEMBER PLEASANT VALLEY RANCH ESTATES LLC TAX CERTIFICATE FOR THE DISTRICT BOARD OF HEALTH APN: 017-410-38 WASHOE COUNTY TREASURER NOTARY'S SIGNATURE MY COMMISSION EXPIRES: COUNTYOF STATE OF DEPUTY NAME TITLE

DATE

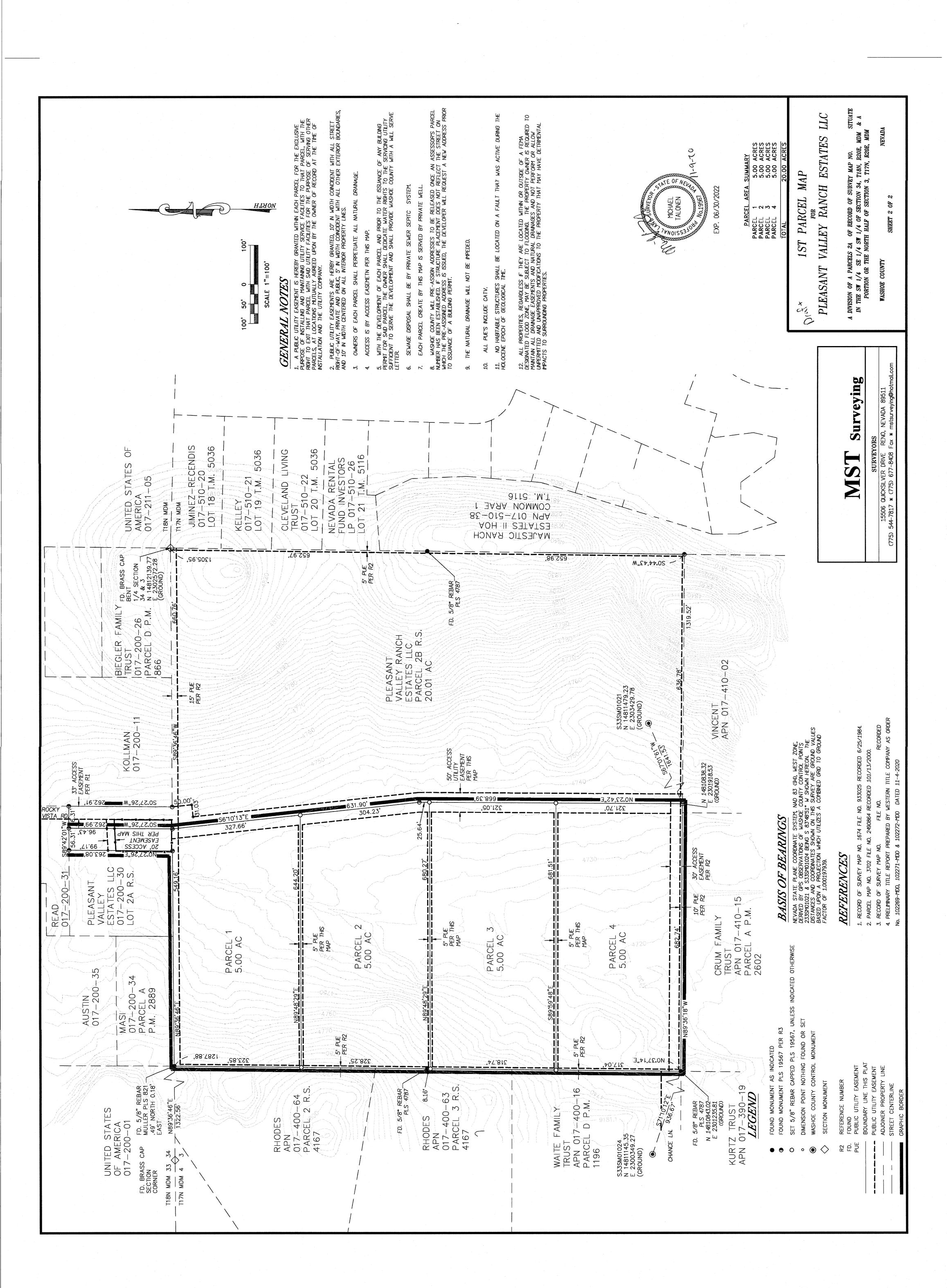
DATE

DATE

NEVADA

SHEET 1 OF 2

AREA 20.00 ACRES



# CERTIFICATE OWNER'S

8 3. WE AGREE TO EXECUTE THE REQUIRED DOCUMENTS ABANDONING ANY EXISTING EASEMENT(S) PURSUANT TO HE PROVISIONS OF N.R.S. 278.010 TO 278.630. AND AUTHORIZE ITS 2. WE AGREE TO EXECUTE THE REQUIRED DOCUMENTS EASEMENT WHICH IS SHOWN HEREON. 1. WE HAVE EXAMINED THIS PLAT AND APPROVE RECORDING. WE THE UNDERSIGNED OWNERS OF THIS MAP DO HEREBY STATE;

4. ALL THE PROPERTY TAXES ON THE LAND FOR THE FISCAL YEAR HAVE BEEN PAID. 5. ANY LENDER WITH AN IMPOUND ACCOUNT FOR THE PAYMENT OF TAXES HAS BEEN NOTIFIED OF THE ADJUSTMENT OF THE BOUNDARY LINE OR THE TRANSFER OF LAND.

STEAMBOAT CREEK

6. WE HEREBY ECCEPT ANY DRAINAGE ONTO OUR PROPERTY RESULTING FROM THIS BOUNDARY LINE ADJUSTMENT.

HARRY C. FRY / MANAGING MEMBER PLEASANT VALLEY RANCH ESTATES LLC

US 395A

# CERTIFICATE NOTARY

STATE OF NEVADA)

COUNTY OF WASHOE)

SMOKEY

BIG

ROCKY VISTA RD

SIGNATURE NOTARY'S



WESTERN TITLE

DATE

# TITLE

THE UNDERSIGNED HEREBY CERTIFIES THAT THIS PLAT HAS BEEN E AND THAT THE OWNERS SHOWN HEREON ARE THE OWNERS OF REISAID LAND; AND THERE ARE NO LIENS OF RECORD AGAINST THE FOR DELINQUENT STATE, COUNTY, MUNICIPAL, FEDERAL OR LOCAL I COLLECTED AS TAXES OR SPECIAL ASSESSMENTS EXCEPT AS SHOBELOW:

TITLE BY:

Y THE WASHOE COUNTY DISTRICT BOARD OF HEALTH. THIS APPROVAL CONCERNS POLLUTION, WATER QUALITY, AND WATER SUPPLY FACILITIES. THIS MAP HAS BEEN LICABLE REQUIREMENTS AND PROVISIONS OF THE ENVIRONMENTAL HEALTH SERVICES COUNTY HEALTH DISTRICT.

VICINITY MAP

CERTIFICATE

OF HEALTH

BOARD

DISTRICT

FOR THE DISTRICT BOARD OF HEALTH

AGENCY CERTIFICATE

GOVERNING

WASHOE COUNTY HAS REVIEWED AND APPROVED THIS MAP.

WAYNE HANDROCK, PLS 20464 WASHOE COUNTY SURVEYOR

DATE

Surveying **MST** 

SURVEYORS 15506 Quicksilver Dr. Reno, 1 544-7817 \* (775) 677-8408 Fax \*

(775)

BY: DEPUTY

COUNTY

TAX CERTIFICATE

THE UNDERSIGNED HEREBY CERTIFIES THAT ALL PR
LAND APN 017-200-30, 017-410-38 & APN 017-4;
YEAR HAVE BEEN PAID AND THAT THE FULL AMOUNTAXES FOR THE CONVERSION OF THE PROPERTY F
BEEN PAID PURSUANT TO N.R.S. 361A.265.

WASHOE COUNTY TREASURER TITLE

SURVEYOR'S CERTIFICATE
1, MICHAEL TALONEN, A PROFESSIONAL LAND SURVEYOR LICENSED IN THE STATE OF NEVADA, CERTIFY THAT:

1. I HAVE PERFORMED A FIELD SURVEY SUFFICENT TO LOCATE AND IDENTIFY PROPERLY THE PROPOSED BOUNDARY LINE ADJUSTMENT.

2. ALL CORNERS AND ANGLE POINTS OF THE ADJUSTED BOUNDARY HAVE BEEN DEFINED BY MONUMENTS OR WILL BE OTHERWISE DEFINED ON A DOCUMENT OF RECORD AS REQUIRED BY NRS 625.340.

3. THIS PLAT IS NOT IN CONFLICT WITH THE PROVISIONS OF NRS 278.010 TO 278.630, INCLUSIVE.

4. I HAVE PREPARED THIS MAP AT THE INSTANCE OF PLEASANT VALLEY RANCH ESTATES LLC.

5. THE SURVEY WAS COMPLETED ON NOVEMBER 5TH, 2020.


6. THE PROPERTY SURVEYED BEING SITUATE IN THE SW 1/4 SE 1/4 SW 1/4 OF SECTION 34, T18N, R20E, MDM & A PORTION OR THE NORTH HALF OF SECTION 3, T17N, R20E, MDM , MOUNT DIABLO BASE MERIDIAN, COUNTY OF WASHOE, STATE OF NEVADA.

7. NO ADDITIONAL PARCELS ARE CREATED AS A RESULT OF THIS BOUNDARY LINE ADJUSTMENT.

MAP

VICINITY

NOT TO SCALE



N. C REQUEST OF MST SURVEYING
INC. THIS \_\_\_\_ DAY OF\_\_\_\_\_
2021, AT \_\_\_\_ MINUTES PAST
\_\_\_\_ O'CLOCK\_\_\_.M., OFFICIAL
RECORDS OF WASHOE COUNTY,
NEVADA R RECORI

SUPPORTING A BOUNDARY LINE ADJUSTMENT

SURVEY

OF

RECORD

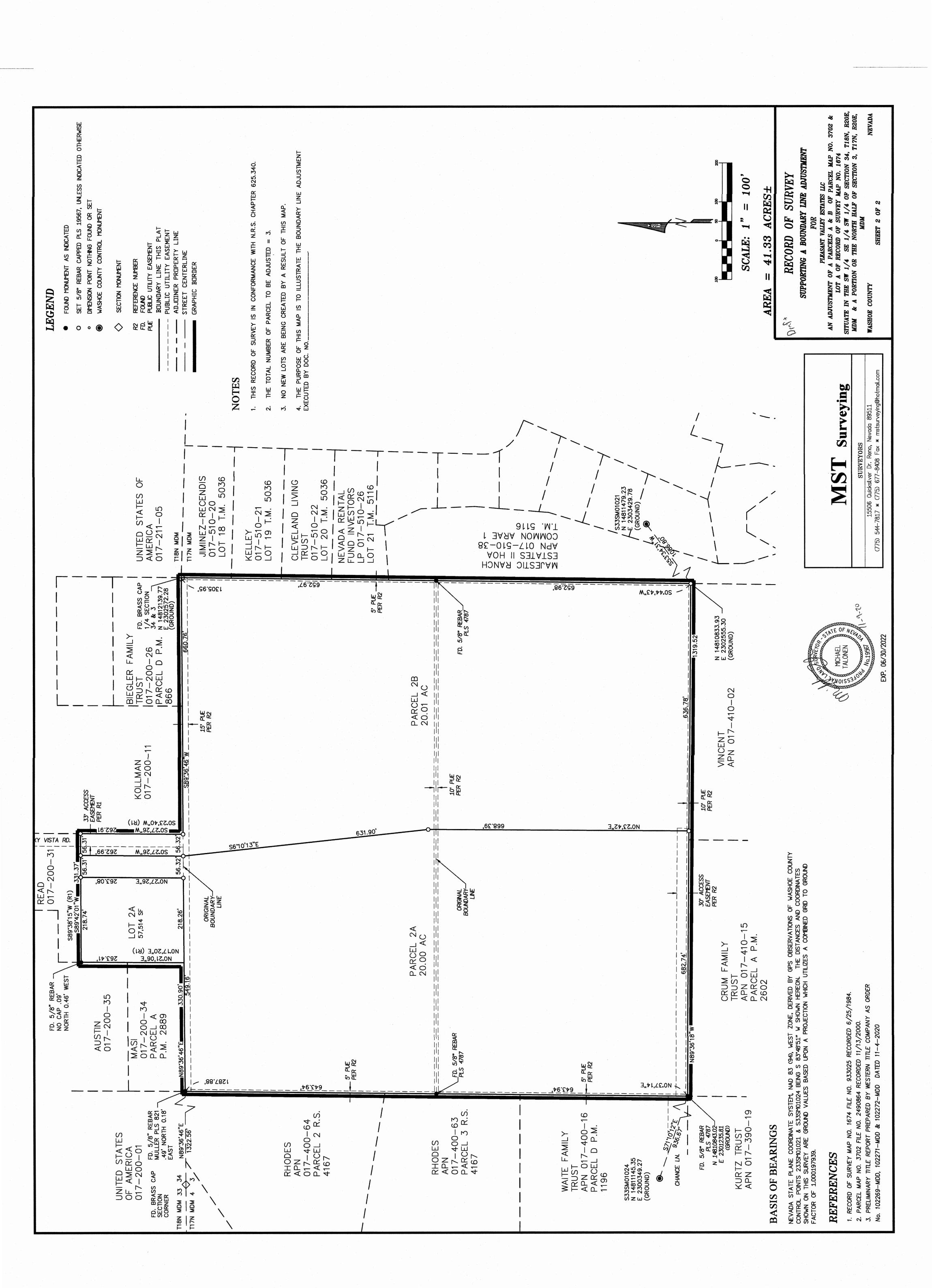
AN ADJUSTMENT OF A PARCELS A & B OF PARCEL MAP NO. 3702 & LOT A OF RECORD OF SURVEY MAP NO. 1674

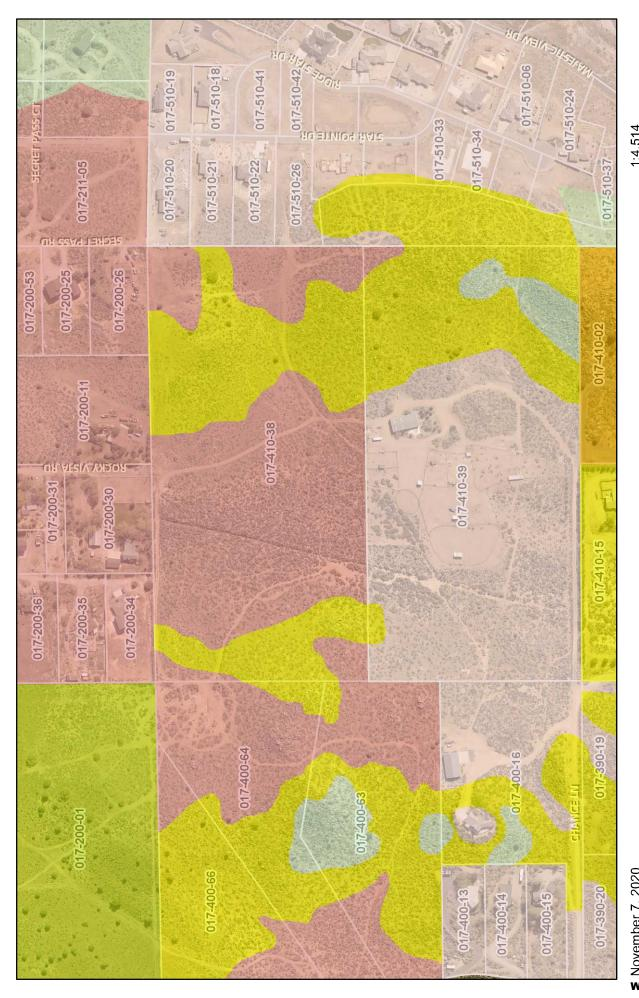
SITUATE IN THE SW 1/4 SE 1/4 SW 1/4 OF SECTION 34, T18N, R20E, MDM & A PORTION OR THE NORTH HALF OF SECTION 3, T17N, R20E, MDM WASHOE COUNTY

SHEET 1 OF 2

NEVADA

WTPM20-0014 EXHIBIT F





840 ft 250 m Washoe County Source: Esri, Maxar, GeoEye, Earthstar Geographics, CNES/Airbus DS, 1:4,514 420 125 210 62.5

This information for illustrative puroposes only. Not be used for boundary resolution or location and not intended to be used for measurement, calculation, or delineation. Washoe County Technology Services - Regional Services Division, 1001 E. 9th St. Building C-200, Reno, NV 89512 www.washoecounty.us/gis (775) 328-2345

November 7, 2020 MTPM20-0014 EXHIBIT F